RUSSIAN ACADEMY OF SCIENCE: Institute of Geography, Moscow Institute of Biological Problems of Cryolithozone, Siberian Branch, Yakutsk Melnikov Permafrost Institute, Siberian Branch, Yakutsk Institute of Biology, Komi Scientific Center, Syktyvkar

Lomonosov Moscow State University Dokuchaev Soil Science Institute, Russian Academy of Agricultural science, Moscow

# DIVERSITY OF SOILS OF COLD ULTRA-CONTINENTAL CLIMATE

Guidebook-monograph for the "Mammoth" ultra-continental WRB field workshop. Sakha (Yakutia). August 17-23, 2013



Authors: R.V.Desyatkin, S.V.Goryachkin, D.E.Konyushkov, P.V.Krasilnikov, M.P.Lebedeva, M.A.Bronnikova, A.R.Desyatkin, A.N.Fedorov, S.F.Khokhlov, E.M.Lapteva, N.S.Mergelov, M.V.Okoneshnikova, V.A.Shishkov, I.V.Turova, E.P.Zazovskaya

Editors: S.V.Goryachkin, D.E.Konyushkov, P.V.Krasilnikov

Moscow-Yakutsk

### RUSSIAN ACADEMY OF SCIENCE: Institute of Geography, Moscow Institute of Biological Problems of Cryolithozone, Siberian Branch, Yakutsk Melnikov Permafrost Institute, Siberian Branch, Yakutsk Institute of Biology, Komi Scientific Center, Syktyvkar

Lomonosov Moscow State University Dokuchaev Soil Science Institute, Russian Academy of Agricultural Science, Moscow

# DIVERSITY OF SOILS OF COLD ULTRA-CONTINENTAL CLIMATE

Guidebook-monograph for the "Mammoth" ultra-continental WRB field workshop. Sakha (Yakutia). August 17-23, 2013

Authors: R.V.Desyatkin, S.V.Goryachkin, D.E.Konyushkov, P.V.Krasilnikov, M.P.Lebedeva, M.A.Bronnikova, A.R.Desyatkin, A.N.Fedorov, S.F.Khokhlov, E.M.Lapteva, N.S.Mergelov, M.V.Okoneshnikova, V.A.Shishkov, I.V.Turova, E.P.Zazovskaya

Editors: S.V.Goryachkin, D.E.Konyushkov, P.V.Krasilnikov

**Moscow-Yakutsk** 

2013

Different morphological, mineralogical, chemical and temperature characteristics of soils of Central (Sakha) Yakutia are elucidated in this book. Information on soil-forming factors – climate, topography, parent materials and vegetation is also explicated in the book. The main types of soil profiles are classified in WRB (2006), Soil Taxonomy (2010) and Russian classification system (2004, 2008).

The book is printed in accordance with the decision of the Scientific Council of the Institute of Geography, Russian Academy of Science

**REVIEWERS**:

Prof. Dr. V.O.Targulian

Prof. Dr. N.B.Khitrov

Printed with financial support of Division 1 (Soil in Space and Time) of the International Union of Soil Sciences



© Institute of Geography, Russian Academy of Sciences, 2013

© Authors, 2013

ISBN 978-5-89658-049-2

## Contents

INTRODUCTION (P.V.Krasilnikov)	5
PART I	
GENERAL CHARACTERIZATION OF ENVIRONMENTAL CONDITIONS	7
Geological settings (D.E.Konyushkov, R.V.Desyatkin)	8
Climate and soil temperature dynamics (D.E.Konyushkov, R.V.Desyatkin, A.R.Desyatkin)	13
Geocryological conditions (D.E.Konyushkov, A.N.Fedorov)	17
Vegetation (D.E.Konyushkov, R.V.Desyatkin)	19
SOILS AND SOIL COVER PATTERNS – GENERAL SCOPE (D.E.Konyushkov,	
R.V.Desyatkin, S.F.Khokhlov)	21
ALAS PHENOMEN: SPECIFIC FEATURES, GENESIS AND DYNAMICS	
(R.V.Desyatkin, A.R.Desyatkin)	25
AGRICULTURE AND OTHER ANTHROPOGENIC ACTIVITY IN CENTRAL	
YAKUTIA (R.V.Desyatkin, M.V.Okoneshnikova)	28

## PART II

SOILS OF CENTRAL SAKHA (YAKUTIA) (S.V.Goryachkin, R.V.Desyatkin,	
E.M.Lapteva, M.N.Lebedeva, N.S.Mergelov, P.V.Krasilnikov, V.A.Shishkov, I.V.Turova	
E.P.Zazovskaya)	30
METHODS OF STUDY	30

## DAY 1

Vilyui road. Cambic Turbic Cryosol. Profile 11	33
Vilyui road. Turbic Cryosol Reductaquic. Profile 12	39
Sand hills near Tabaga. Haplic Stagnosol Arenic Turbic. Profile 15	41
DAY 2	
Abalakh alas vicinities. Haplic Cryosol Albic Luvic Sodic. Profile 14	43
Abalakh alas. Salic Fluvisol. Profile 13-1	49
Abalakh alas. Stagnic Solonetz Turbic. Profile 13-2	53
DAY 3	
Desyatkin Alas. Cryic Limnic Histosol. Profile 9-1	57
Desyatkin Alas. Thapto-Histic Limnic Fluvisol. Profile 9-2	59
Desyatkin Alas. Endogleyic Stagnosols Albic Arenic Turbic. Profile 9-3	61
Observation point. Khonorosh alas. Bulgunyakh (pingo)	63

## DAY 4

Tabaga post-agrogenic soil. Stagnic Cambisol Calcaric. Profile 2-1	64
Tabaga post-agrogenic soil. Luvic Phaeozem Albic Turbic. Profile 2-2	67
Tabaga post-agrogenic soil. Calcic Mollic Solonetz Albic. Profile 2-3	74
Observation point. Badland on icy permafrost	76
Lena terrace. Stagnic Chernozem Molliglossic Turbic. Profile 5	77
Lena terrace. Mollic Endogleyic Solonetz Turbic. Profile 6	80
Lena terrace. Hyposalic Solonetz. Profile 7	82
SOME GENERAL CHARACTERISTICS OF SOILS	88
Cryogenic microfeatures	88
Soluble salts in investigated soils	89
DAY 5.	
Lena pillars	90
CONCLUSION (S.V.Goryachkin)	92
ACKNOWLEDGEMENTS	93
REFERENCES	94

#### **INTRODUCTION**

The World Reference Base for Soil Resources (WRB) (IUSS Working Group WRB, 2006) was created as a common project of two international groups, working on improving the legend for the FAO-UNESCO World Soil Map, and an International Reference Base. The main objective of the WRB is to serve as a tool for the evaluation of global soil resources. Another important task is to help correlate numerous national classifications. It was not intended to replace national classifications, rather to permit working out a common language for the specialists, a kind of 'soil Esperanto'. Also it would help soil scientists communicate with specialists in close disciplines, who have been dissatisfied with the absence of a uniform simple soil classification. The last, but not the least function of the WRB is to serve as a legend for international soil maps. Though the precursor of the WRB, the legend for the World Soil Map (FAO-UNESCO, 1974), was made for a map of the scale 1:5,000,000, and reflected only the most general traits of soils; the latest versions were much more detailed. It permitted using it for medium-scale soil mapping in several countries, for example in Mexico, which used the FAO-UNESCO legend for soil resources inventory and then adopted the WRB as a basis for soil survey (Cruz-Gaistardo et al, 2006). A good example of successful use of the WRB for soil cartography is the recently published Soil Atlas of Europe (Jones et al, 2006). World Reference Base was adopted by the International Union of Soil Sciences as a basic system for classifying and correlating soils for international communication.

The history of the WRB started with the establishment of a group working on the legend of the Soil Map of the World in the 1960s. However, officially the work on an International Reference Base of Soil Resources started in 1980–81 after meetings in Sofia as a follow-up on the Soil Map of the World (IUSS Working Group WRB, 2006). In 1992 the International Reference Base was renamed as the World Reference Base, and it was decided that the World Soil Map legend should serve as a basis for the system whereas initially it have been developed independently. In 1994 the first draft of the WRB was presented (Spaargaren, 1994), and in 1998 the first official edition was published (FAO-ISRIC-ISSS, 1998). The second edition appeared in 2006 (IUSS Working Group WRB, 2006); since then minor corrections were made, but no official publications are available. Current progress in the development of the WRB can be monitored at the web sites and one can find more details on the history of the WRB in the texts of both editions (FAO-ISRIC-ISSS, 1998; IUSS Working Group WRB, 2006) and in a number of relevant publications (Nachtergaele et al, 2000; Deckers et al, 2005). The 3<sup>rd</sup> edition of the WRB is under preparation and is supposed to be published for the 20<sup>th</sup> World Congress of Soil Science (Jeju, Korea) in 2014.

The strength of the WRB as a world system is based on its continuous improvement with active participation of soil scientists from various countries. One of the most effective tools for the improvement of the WRB is the system of Field WRB Tours. Local scientists, who consider that their soils do not fit well in the classification, prepare a number of reference profiles that they consider difficult to classify in

5

the frames of the WRB, and invite the WRB Working Group members together with international and local experts, and discuss these profiles directly in the field. From the date of publication of the Draft version of WRB the Working Group encourages people to organize such tours, and the tours take place practically on an annual basis. The latest tours include field workshop in Norway (2010), in Wroclaw, Poland (2011) and Tasmania, Australia (2012). Also the WRB members use an opportunity to attend the tours linked to various scientific events not related directly with activities of the Working Group. The idea to organize a WRB field tour to the extra-continental areas of Siberia appeared many years ago. The environments of Eastern Siberia, especially of the Sakha Republic, have no analogues in the other parts of the world. Consequently, the soils are also unique there, and the WRB only partly covers the diversity of soils found in the extra-continental areas of Russia, or just do not reflect the peculiarity of these soils. The region has a high variety of soils, some of which can be a nightmare for a soil geographer: steppe soils with deep dark A horizon over permafrost, saline and alkaline soils under coniferous forest, ubiquitous soils with pale-brown B horizon etc. These exotic soil profiles deserved special attention of soil classifiers, but only now the organizers managed to overcome all the issues related to the remoteness of the sites and the lack of infrastructure and finally invite the experts from all over the world for participating in this Ultra-Continental Mammoth WRB Tour. It was a result of a joint effort of the staff of the Institute of Biological Problems of the Cryolithozone (Yakutsk) and the Institute of Geography (Moscow) of the Russian Academy of Sciences (RAS), with an assistance and support of the Institutes of Biology of Komi and Karelian Research Centers of RAS, Melnikov Permafrost Institute (Yakutsk), Dokuchaev Soil Science Institute (Moscow) and Moscow State University. The tour would be impossible without a continuous support of the WRB Working Group, the Commission 1.4. "Soil Classification" and the 1<sup>st</sup> Division "Soils in Time and Space" of the IUSS. The Chair of the Division 1 Professor Karl Stahr receives a special gratitude for the financial support for conducting some complex chemical analysis.

We cordially welcome all the participants at this tour and hope that it will bring new concepts and ideas to the World Reference Base for Soil Resources.

## PART I GENERAL CHARACTERIZATION OF ENVIRONMENTAL CONDITIONS

After a 6.5-h flight over 4883 km, the participants arrive to Yakutsk, the capital of the Sakha (Yakutia) Republic, the largest federal subject of the Russian Federation. The territory of Yakutia (3 103 200 km<sup>2</sup>) extends from 105°E to 165°E (2500 km) from the west to the east. It is divided into the western (within the Siberian Platform) and eastern (the Verkhoyansk-Chukotka folded zone) parts by the boundary stretching along the western foothills of the Verkhoyansk Range, to the east of the Lena and Aldan rivers. Plain area with elevations of less than 200 m asl to the north and east of Yakutsk represents the vast Central Yakutian Lowland with its widest part in the lower Vilyui River basin. Thus, the tour takes place in Central Yakutia (Fig. 1), the area with the cold ultracontinental climate, deep permafrost, active thermokarst, and diverse soil and vegetation conditions against the background of a relatively flat macrotopography. The presence of steppe dark-colored soils, solonetzes, and even solonchaks amidst the taiga areas with boreal forest vegetation and boggy areas is the most striking feature of the soil cover of this region.

A vast body of literature is devoted to various aspects of the environmental and soil conditions in Central Yakutia. However, most of the works are in Russian and are low available to foreign researchers. Three important sources of comprehensive information in English are the paper by T.L. Pewe and A. Journaux devoted to the origin and properties of loesslike silt in Central Yakutia (1983), the recently published monograph on plant biodiversity and ecology of Yakutia by the team of authors from the Institute for Biological Problems of the Cryolithozone (ed. by E.I. Troeva et al., 2010), and a chapter devoted to the soil cover of Central Siberia in the Cryosols monograph (ed. by J.M. Kimble, 2004). In this guide, brief information about the environmental conditions of Central Yakutia is given below.



Fig. 1. Trip to Central Yakutia

#### **GEOLOGICAL SETTINGS**

**Tectonics.** Central Yakutia lies in the southeastern part of the Siberian Platform. The base of the platform is composed of the Archean schist and Early Proterozoic granitoid intrusive rocks. It outcrops to the surface within the Aldan Shield (to the south of the meridional section of the Aldan River) and the Anabar Shield to the northwest, beyond the Polar Circle. These two major uplifts of the base of the platform are separated by the vast Vilyuisk syneclise in the eastern part of the platform opened to the Verkhoyansk Foredeep to the east (Fig. 2). In the central part of the syneclise, the depth of the crystalline base of the platform is up to 10 km. The Vilyiusk syneclise is filled with Paleozoic and Mesozoic sediments. Mesozoic sediments predominate in the Verkhoyansk Foredeep. In the Cenozoic era, the center of descending movements shifted to the southeast of the axis zone of Vilyuisk syneclise, in the area of the Lower Aldan Depression, which is filled by a thick layer of Oligocene–Neogene and Quaternary deposits. The northern periphery of the Aldan anteclise (monoclize) is characterized by a gradual descent of the basement surface towards the north; this general pattern is complicated by the Yakutsk uplift of the platform base.

The character of neotectonic movements is shown on the schematic map by red "up" (uplift) and "down" (subsidence) arrows. Within the central part of the study area, these movements have been small (less than 0.1 km). This has resulted in a low dissection of the surface relief by the erosional network with a predominance of plain topography. Descending movements of high magnitude (1 km) have taken place in the northern part of the Aldan Depression. Ascending movements of moderate to high intensity have been observed on the northern slope of the Aldan anteclise in the south-southwest (including the Lena Pillars site) and within the Verkhoyansk Range to the north.

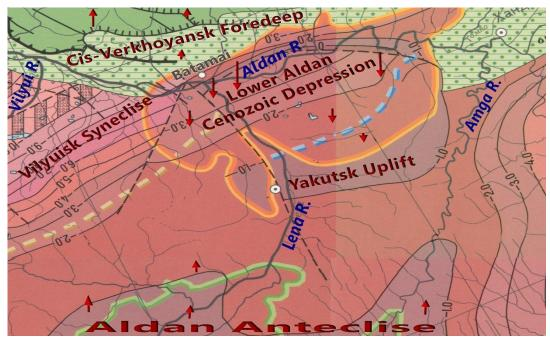


Fig. 2. Tectonic scheme of Central Yakutia (adapted from Milanovskii, 2006)

The tectonic structure of the region is seen in the stratigraphy of the rocks; it is also important in the context of the development of permafrost and its thickness controlled not only by the climatic conditions but also by the values of the geothermal heat flux ensuring degradation of permafrost from the bottom. In this part of Central Siberia, its maximum values (up to 50-60 mW/m<sup>2</sup>) are in the central part of the Vilyuisk syneclise; they decrease to about 20 mW/m<sup>2</sup> on the northern slope of the Aldan anteclise (Balobaev, 1991).

**Stratigraphy**. A schematic geological map of Central Yakutia is shown in Fig. 3. The Late Proterozoic and Cambrian deposits on the northern slope of the Aldan anteclise are represented by the marine and lagoon dolomite and limestone with interlayers and lenses of gypsum, salt-bearing rocks, and red-earth deposits. Paleozoic marine and continental deposits are known in the western part of the Vilyuisk syneclise. Among them, kimberlite rocks of the Ordovician–Early Carboniferous periods—the source of Yakutian diamonds—should be noted; the western and northwestern parts of the syneclise were also characterized by the trappean basaltic volcanism in the Late Permian and Triassic periods. The Jurassic and Cretaceous terrigenous continental sandy-silty-clayey deposits filling the Vilyuisk syneclise contain coal layers.

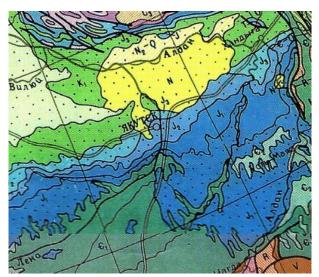


Fig. 3. Geological map of Central Yakutia.

The Oligocene deposits in the Lower Aldan Depression are represented by gray different-grained sands with gravels. In the axial part of the Lower Aldan Depression, alluvial and lacustrine-alluvial sands of the Miocene and Pliocene ages have the total thickness of more than 700 m. The Pliocene ferruginated sands of 4–15 m in thickness compose the upper layers of the Tabaga strath terrace (one of the oldest Lena terraces with absolute heights about 150 m a.s.l. on the left bank of the river).

The Late Pliocene deposits are represented by differently-grained sands with gravels; They cover

Lena terraces at the heights of 110–120 m a.s.l. (the Cherendyai suite) and 80–90 m a.s.l. (the Tustakh suite). Wedge shaped sand pseudomorphs that substituted initial relatively thin epigenetic ice wedges are known in these deposits attesting to the stage of severe cooling in the Late Pliocene.

The Quaternary history of the region, including the genesis of parent materials, is a matter of numerous discussions (Solov'ev, 1959; Alekseev, 1961; Biske, 1964; Ivanov, 1984; Kolpakov, 1983; Pewe & Journaux, 1983; Popp, 2006). It is generally accepted that the Middle and Late Pleistocene glaciers covered the Verkhoyansk Range and left glacial, glaciofluvial, and glaciolacustrine deposits and typical landforms at the western foothills to the north-northeast of the Aldan and Lena rivers. About 100

km to the south of Yakutsk, within the denudation plain composed of the noncalcareous Jurassic and calcareous Cambrian rocks, the mantle of Quaternary deposits is very thin or absent, and the soils develop from the bedrock residuum.

The vast territory of the Central Yakutian Lowland is considered the ancient alluvial plain with a series of Lena terraces. As noted above, the most ancient terrace surfaces are composed of the Pliocene alluvial sands. In the middle reaches of the Lena River, three groups of terraces are distinguished: (a) low accumulative terraces, (2) middle accumulative-erosional terraces, and (3) high erosional terraces (Solov'ev, 1959; Alekseev, 1961). There is no commonly accepted stratigraphic scheme of the terrace deposits (Table 1).

Terra	Sol	lov'ev, 1959	ev, 1959 Alekseev, 1961						
ce	H above the river, m	Terrace name	H above the river, m	Terrace name	(Composition, 1979)				
		Low accu	mulative terra	aces					
-	8-10	Floodplain	-	Floodplain	-				
Ι	14-18	Yakutsk	18-20	1st terrace	-				
Π	18-22	Sergelyakh	-	-	9-10 ka				
	Middle-high accumulative-erosional terraces								
III	25-36	Kerdemsk	25-30	2nd terrace	-				
IV	56-78	Bestyakh	35-40	3rd terrace	-				
v	66-98	Tyungyulyu	50-60	4th terrace	14-22 ka				
VI	116-134	Abalakh	70-80	5th terrace	> 45-56 ka				
VII	156-176	Magan	100-120	6th terrace	-				

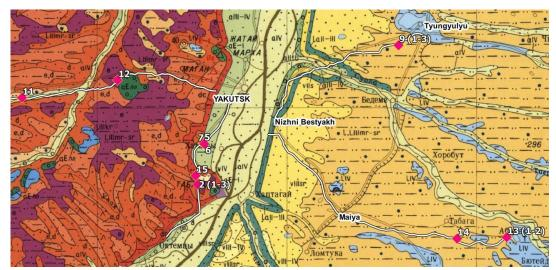
 Table 1. Stratigraphic division of the low and middle terraces in the middle reaches of the Lena
 River according to different researchers

The Lena floodplain with relative heights of 3–9 m extends along the river channel; it widens from 2-3 km in the southwestern part to 6 km in the northern part; it is mainly composed of sands forming ridged topography.

The first terrace has a total width of up to 4-5 km; it is elevated by 10-12 m above the river and has a gently undulating topography with swampy hollows. It is composed of sands, loamy sands and loams and is actively used for agriculture.

The second terrace around Yakutsk (18–22 m above the river) is relatively narrow and is strongly dissected by oxbow depressions and thermokarst. It is composed of sands and is mostly covered by pine and larch forests.

The Bestyakh terrace on the right bank of the river is elevated by 56-78 m above the river and represent a wide (15–20 km) strip of predominantly sandy alluvial deposits of 60–115 m in thickness. Its surface is strongly affected by eolian processes with the formation of sand dunes, ridges, and other eolian landforms. On the map (Fig. 4), it is indicated by yellow color (vIIIsr – eolian sediments of the Late Pleistocene (Sartan) age). To the east, it is gradually replaced by the V (Tyngyulyu) terrace (66–98 m above the river; 25 to 40 km in width). The upper part of this terrace (about 30 m) is composed of the Ice Complex deposits – silty sands and silt loams with syncryogenic ice wedges. The radiocarbon age of the sediments was determined at 14–22 ka (Composition..., 1979). Their origin is open to argument. The four major hypotheses are the (a) fluvial, (b) fluvial-lacustrine with in situ cryogenic alteration, (c) in situ cryogenic alteration, and (d) eolian. In Fig. 4, this terrace is indicated as L,LIIImr-sr: Lacustrine and eolian cryogenic loamy sands of the Murukta-Sartan periods (Late Pleistocene glaciation). The terrace surface is complicated by relatively shallow (10 to 30 m) thermokarst depressions (alases); the largest of them, including the Tyungyulyu alas are confined to the transitional zone between the V and VI terraces. The area of alas depressions in the northern part of this terrace constitutes up to 30-50% (Geocryology of the USSR, 1989).





The VI (Abalakh) terrace is distinctly elevated relative to the V terrace; it is the largest of the accumulative Lena terraces in the area of Yakutsk; the thickness of the Ice Complex within this terrace is from 15 to 80 m; it is underlain by the ice rich sandy, gravelly, and loamy deposits. On the map (Fig. 4), the upper deposits on this terrace are shown by the same symbols (L,LIIImr-sr). The radiocarbon age of the deposits is estimated at 45–56 ka (Composition..., 1979). Thermokarst depressions within this terrace are generally deeper (30-60 m) (General Geocyology, 1989). Higher and more ancient river terraces belong to the surface of the erosional-accumulative plain; the mantle of Quaternary deposits on them is thin; the topography is complicated by erosional landforms, shallow thermokarst depressions, and various solifluction and frost heave microforms. On the map, these surfaces are shown in reddish colors with

separation of eluvial (e) (divides) and deluvial (colluvial) (d) (slopes) deposits derived from the underlying Neogene and more ancient sediments. The lacustrine (swampy-lacustrine) sediments filling thermokarst depressions (blue color on the map) are of the Holocene age.

Salinization of parent materials. A characteristic feature of surface deposits within the ancient alluvial plain and in the modern valley of the Lena River is the presence of soluble salts. Sediments of the Ice Complex contain about 0.27% of soluble salts with a maximum of up to 3.2%. Sandy alluvial sediments of the second terrace contain about 0.01-0.02% of salts (predominantly, sodium and calcium bicarbonates), whereas silty loamy sands of the floodplain facies contain 0.3–0.5% of salts with a predominance of sodium chlorides and sulfates. Maximum salinization (up to 5–8%) is typical of the areas, where highly saline solutions of cryopegs in permafrost are discharged to the surface. Thus, Central Yakutia is the area of considerable continental salinization. The origin of salts is related to the evaporative water regime established in the Late Pleistocene and to the presence of salt- and gypsum-containing layers in the Cambrian deposits eroded by the Lena River upstream. The evaporation of floodwater results in the concentration of salts in the river sediments with their further redistribution in the landscape by various processes. More detailed information about soil salinization patterns is given below in the section devoted to the soil cover of the region.

**Geomorphologic conditions of Central Yakutia.** Figure 5 illustrates the general scheme of geomorphologic conditions in the region. A generally plain of gently undulating topography of the ancient alluvial plain should be noted. The absolute heights of the territory range from about 83 m asl (Lena River) to 110-130 (Bestyakh terrace), 130-180 (Tyngyulyu terrace), 200-250 m asl (Abalakh terrace) on the right bank and 200--300 m asl (Magan and Tabaga terraces on the left bak). Mesotopographic features related to thermokarst and other processes are described in the section devoted to permafrost.

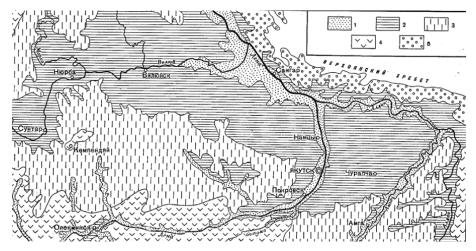


Fig. 5. Geomorphologic Map of Central Yakutia: (1) recent alluvial plains, (2) ancient alluvial plain, (3) denudation plateau composed of noncalcareous Mesozoic rocks (sands, clays, silts with gravelly interlayers), (4) denudation plateau composed of calcareous Paleozoic rocks, and (5) plain composed of glacial and glaciofluvial deposits (Elovskaya et al., 1966).

#### CLIMATE AND SOIL TEMPERATURE DYNAMICS

The climate of Central Yakutia is specified by its location in the center of the vast Eurasian landmass, where the influence of Atlantic wet air masses from the west is attenuated; it is also protected from the influence of summer monsoons from the Pacific coast. The Siberian anticyclone predominates in the winter with a small amount of snowfall. Sunny weather predominates in the summer. The "rainy" season is in the late summer and early fall.

According to the Koppen climate classification, Central Yakutia is the only world region with two two subtypes of cold climate (D) with winter temperatures  $<-38^{\circ}$ C and with very dry (Dwd) or moderately dry (Dfd) winter conditions. This is the cold ultracontinental type of climate with the annual amplitude of temperatures up to 90–100°C.

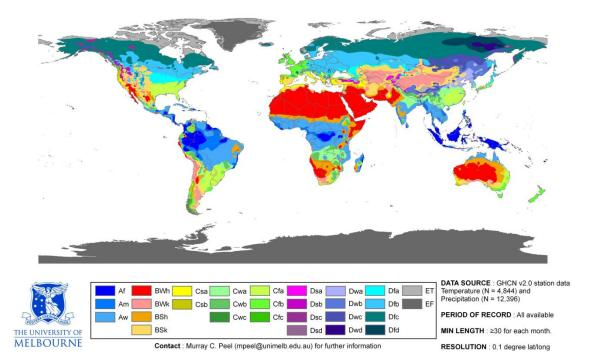




Fig. 6. Central Yakutia on the climatic map of the world (M. Peel et al., 2007).

According to weather records at Yakutsk station, the winter season with subzero temperatures lasts for 210 days (from the middle of October to the end of April), and the snow cover depth averages 30 cm. The summer period with above-zero temperatures lasts from the end of May to the beginning of September (128 days). Transitional spring and fall periods are relatively short. In summer, air warms up considerably: the mean July temperature is 18.5°C, and maximum temperatures may reach 38°C. The accumulated sum of daily temperatures above 10°C is up to 1800 degree-days in Yakutsk and decreases to 1200-1500 degree-days within elevated terraces. At the same time, frosts may occur in any summer month. The mean January temperature is -44.5°C, and the absolute minimum is -64°C. The rainfall in June–August is 98 mm; during the warm season, 131 mm; precipitation of the cold period is 65 mm. The annual precipitation in different parts of the study area varies from 187 to 284 mm. The potential evaporation from the soil surface is estimated at 400 mm. Thus, this is the region with subarid to arid climate.

Central Yakutia is a region, where a tendency for global warming is distinctly pronounced. In the 19th century, the mean annual air temperature in Yakutsk was -11.2°C; at the beginning of the 21st century, it is about -8 to  $-9^{\circ}$ . The rise in temperatures has been particularly distinct (by more than 2°C) in the recent 40 years (Fig. 7) (about 0.08°C/yr) (Skryabin & Varlamov, 2013).

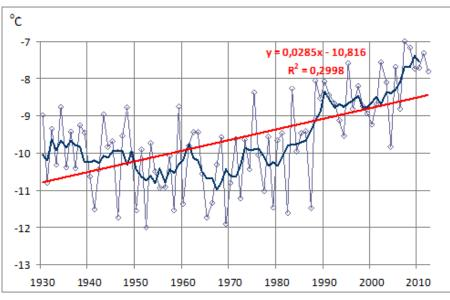


Fig. 7. Dynamics of annual air temperatures in Yakutsk.

During the period of instrumental weather observations in Yakutsk (1888–2013), annual precipitation has increased by 15–20%, mainly at the expense of summer rainfall (Fig. 8).

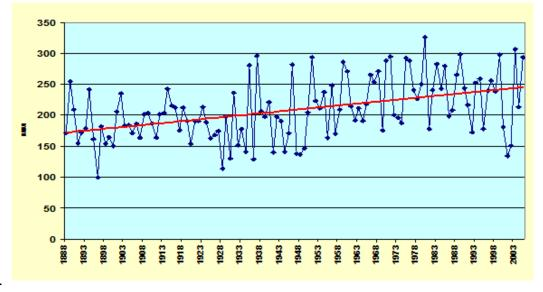


Fig. 8. Dynamics of annual precipitation in Yakutsk.

These changes have led to activation of thermokarst phenomena However, tendencies in changes of the surface ground (permafrost) temperatures are different. In general, the rise in permafrost temperatures is considerably smaller. According to Skryabin, Skachkov, and Varlamov (2003) this is mainly explained by a tendency for thinning of the snow cover. Measurements of ground temperatures were performed in 2002–2010 at several key sites with different soil conditions. The mean annual temperature in that period was –8.1°C (by 2.1°C higher than the climatic norm). In six years out of nine, winter seasons were also characterized by considerable precipitation (118–176% of the norm). The key sites characterized typical soiscapes of Central Yakutia with the (a) sandy podzolized permafrost-affected soil under pine forest (the warmest soil with deep thawing), (b) loamy permafrost-affected Pale (Palevaya) solodic soil under larch forest, and (c) xeromorphic permafrost-affected soil of alas depression (upper belt) under herbs. The results are presented in Figs. 9 and 9a.

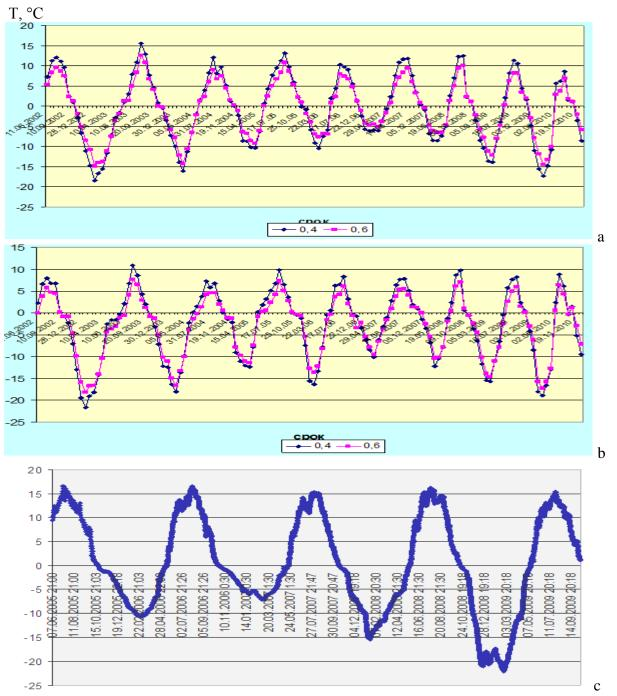


Fig. 9. Soil temperatures at the depths of 40 and 60 cm in soils under (a) pine and (b) larch forests and under (c) grassy meadow (40 cm).

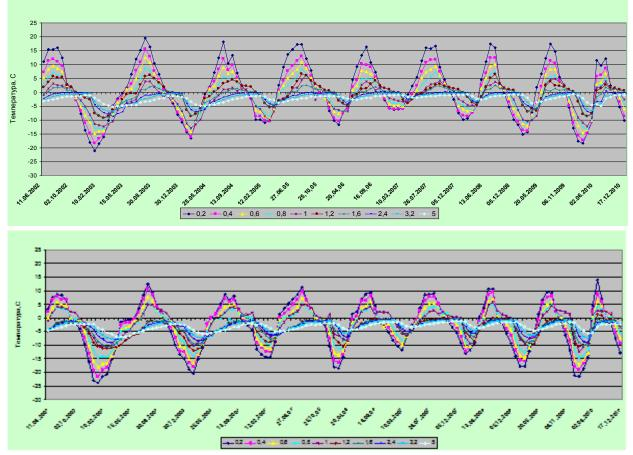


Fig. 9a. Soil temperatures at different depths in the (a) sandy soil under pine forest and (b) loamy soil under larch forest.

The major conclusions can be formulated as follows. The sandy soil under pine stand is well provided with heat. Temperatures in the upper 20 cm reachedh 20°C in the warmest years. Temperatures above 10°C penetrated to 40–60 cm. The thawing depth varied from 2 to 2.7 m. The pattern of soil freezing depended on the soil moistening in the summer. In wet years, the soil freezing proceeded slower. The soil freezing proceeded both from the top and from the bottom; upper and lower frozen layers merged at a depth of 1.2-1.6 m in December in dry years and at the beginning of February in wet years. The mean annual temperature at a depth of 0.5 m was about -0.5°C.

Soil freezing-thawing processes under larch forest proceeded slower. Temperatures above  $10^{\circ}$ C penetrated to the depth of 20 cm (in 2003, down to 40 cm). The soil thawing depth varied from 1.2 to 1.5 m. Complete soil freezing took place in the middle of November in dry years and at the end of December in wet years; the merging of the upper and lower frozen layers took place at a depth about 1 m. The mean annual temperature at a depth of 0.5 m was about  $-3^{\circ}$ C. The mean annual temperature of the soil under grassy meadow at this depth was  $-0.35^{\circ}$ C. Thus, virtually all the soils in this area fit the definition of gelic regime. Anthropogenic disturbances lead to a general rise in the soil temperatures and deepening of seasonal thawing to 2-2.5 m (in loamy soils) and down to 3-4 m in dry sandy soils. However, permafrost

is present in most of them, and the lower boundary of seasonal freezing reaches the permafrost table. More detailed information about permafrost conditions is given below.

### **GEOCRYOLOGICAL CONDITIONS**

Initial data on the presence of frozen ground and on the low suitability of Siberian territories for digging wells for water supply in the winter appeared after the settling of Russians. First measurements of air and ground temperatures were performed in the 19th century. On their basis, Heinrich von Wild (1882), developed the first map with indication of the tentative southern boundary of permafrost (Fig. 10).

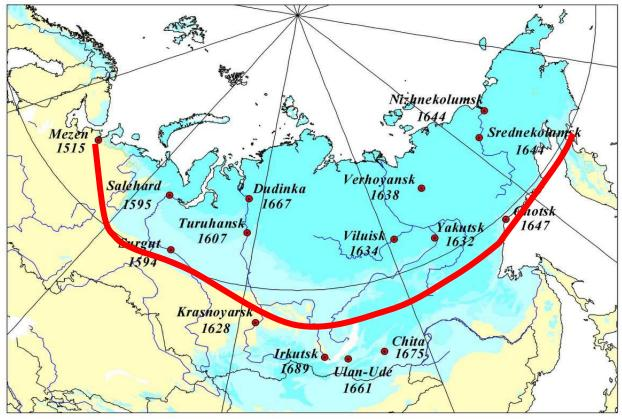


Fig. 10. Distribution of continuous, discontinuous, and sporadic permafrost in Russia and the southern boundary of permafrost determined by Wild. Years of foundation of the most ancient Russian settlements are indicated (from Anisimov et al., 2007).

Since that time, permafrost in central Yakutia has comprehensively been studied, and the famous Permafrost Institute was organized in Yakutsk. In Central Yakutia, a network of deep boreholes that penetrated through the permafrost was established (Fig. 11).

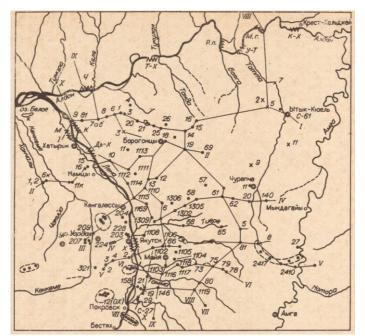


Fig. 11. Location of boreholes and geocryological profiles (Ivanov, 1984).

These data were used to develop the map of ground ice conditions in the area (Fig. 12).

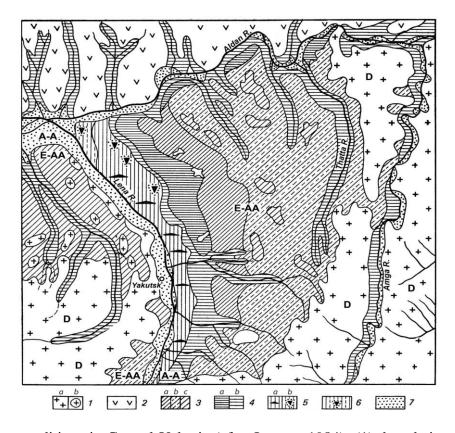


Fig. 12. Ground ice conditions in Central Yakutia (after Ivanov, 1984): (1) denudation plain; ground ice in the form of texture-forming ice and ice wedges (a) and without ice wedges (b); (2) accumulative glacial-glaciofluvial plain; (3) erosional-accumulative Abalakh plain; (a) tectonic escarpment of the plain, (b) widespread occurrence of ice wedges (Ice Complex), (c) sporadic occurrence of ice wedges; (4) Tyungyulyu terrace and its analogues with (a) deep (15 to 60 m) syngenetic ice wedges and (b) relatively small (10–20 m) syngenetic ice wedges; (5) Bestyakh terrace with (a) local ice beds and (b) local syngenetic ice wedges; (6) Kerdemsk terrace with degraded and locally developed ice wedges; (7) river sands with a low ice content.

The permafrost thickness, as well as the permafrost temperature at the depth of zero annual amplitudes (about 15-20 m) are highly variable. Under Yakutsk, permafrost temperatures vary from -2 to -7.1°C. The thickness of permafrost changes from about 200 to 300–500 m. Talik zones are established under large river valleys and, partly, under large lakes in alas depressions.

Annual thawing depths change in dependence on the particular landscape positions and soil and vegetation conditions. A schematic profile of maximum thaw (September 15, 1967) on different elements of the Tyungyulyu terrace is shown in Fig. 13.

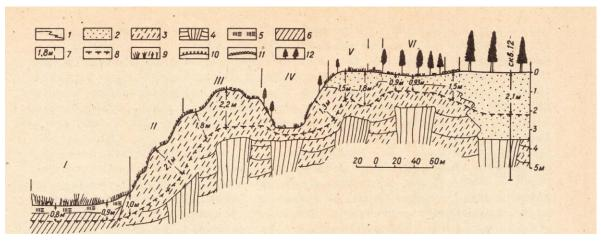


Fig. 13. Maximum depth of seasonal thawing on different elements of the Tyungyulyu terrace (from Ivanov, 1984): (1) lithological boundaries, (2) sand, (3) loamy sand, (4) upper part of the Ice Complex, (5) mineralized peat, (6) silt loam, (7) maximum seasonal thawing, (8) lower boundary of the active layer, (9) herbs, (10) mosses, (11) lichens, (12) larch. I—bottom of the alas; herbs 0.5-0.7 m, peat 0.3-0.4 m; II—slope of southwestern aspect; III—degrading slope of the alas under steppe vegetation; IV—erosional-thermokarst ravine with mosses 15-20 cm; V—forest border; VI—dense larch stand with mosses 10-15 cm.

### VEGETATION

Central Yakutia is traditionally attributed to the middle taiga zone of low-productive larch and pine forests and with meadow-steppe and steppe vegetation on warmer and well-drained sites. The climatic aridity increases at the low levels of the Lena River. Forest vegetation is also absent in thermokarst depressions (alases). It is supposed that the lack of forest vegetation on the first (above the floodplain) Lena terrace is due to the long-term anthropogenic impact on this territory.

Pyrogenesis is also an important factor of vegetation dynamics in central Yakutia. Chevychelov, Perk, and Skrybykina (2005) determined differences in the climatic parameters within taiga, forest-steppe, and meadow-steppe communities as follows:

Zone	Height, m a.s.l	P, mm	Khum	T>10 <sup>0</sup> C	Kcont.
Taiga	270-450	255-304	0,40-0,51	1365-1518	245-272
Forest-steppe	120-270	215-255	0,31-0,40	1518-1645	272-295
Meadow-steppe	90-120	209-215	0,30-0,31	1645-1663	295-298

Khum- humidity factor: precipitation-to-potential evaporation ratio; Kcont - continentality factor (according to N. Ivanov).

A detailed description of vegetation and its history is given in a monograph by Troeva et al. (2010). The major types of vegetation along the routes of the field trip can be judged from a small-scale vegetation map of Central Yakutia. included in the Atlas of Yakutia (Fig. 14).

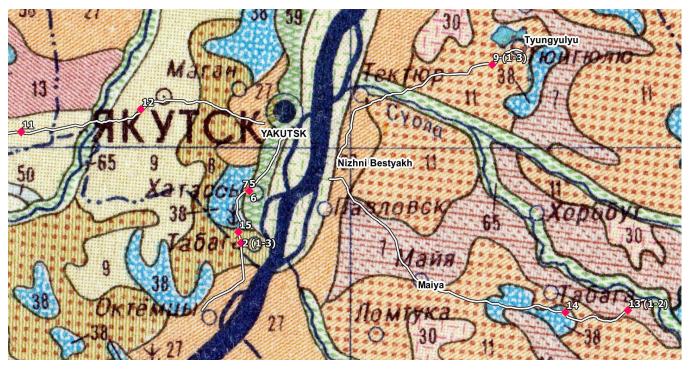


Fig. 14. Major types of vegetation in the study area.

Middle taiga Larch (*Larix gmelinii*, *L. Cajanderi*) forests with (7) cowberry and herbs (*Pyrola incrnata, Thalictrum minus*) in combination with grassy (*Alopecurus arudinaceus, Calamagrostis langsdorffii*) alas meadows; (9) cowberry and herbs (*Pyrola incrnata, Thalictrum minus*) in combination with birch–larch herbaceous (*Poa pratensis, Calamagrostis langsdordfii*) forests; (11) limnas (*Limnas stelleri*) and coweberry in combination with alder–larch cowberry forests and grassy (*Calamagrostis langsdorffii*) and sedge (*Carex juncella*) alas meadows; (13) cowberry-green moss (*Aulaconium turgidum, Ptilidium cillare*) with sedge (*Carex juncella*) and moss (*Sphagnum, Tomenthypnum nitens, Polytrichum commune*) bogs.

Pine (*Pinus sylvestris*) forests with (27) bearberry and lichens (*Cladina stellaris, Cetraria cucullata*) in combination with sparse pine woodland on sands.

Birch (*Betula pedula, B. pubescens*) cowberry forests (38) in combination with larch cowberry forests. Valley meadows (65) with Calamagrostis and sedges and valley larch forests (59) with grassy and sedge meadows.

#### SOILS AND SOIL COVER PATTERNS – GENERAL SCOPE

First studies of Yakutian soils were performed in 1912–1916 under the aegis of the Expedition of the Department for Peoples' Migration. R. Abolin investigated the Lena-Vilyui interfluve, G. Dolenko and K. Nikiforov surveyed the Lena valley and the Lena-Amga interfluve. In the 1920s, soil surveys in the area were performed by A. Krasyuk (1927) and A. Grigoriev (1926). The results of these early studies were summarized by K. Glinka (1927) and by R. Abolin (1929). They were rather controversial. On one hand, the specificity of the region was noted; it was displayed on the first soil map of the Russian Empire compiled by Glinka in 1914, where Central Yakutia was shown as an area of paradoxical combination of podzolic soils typical of taiga and solonetzes and solonchaks typical of southern regions. The great role of permafrost in differentiation of soil cover patterns and in water conservation in the soil profiles was emphasized. On the other hand, this period was marked by the transfer of traditional concepts of soil zonality developed in European Russia onto vast Siberian regions. Podzolic soils typical of European taiga were shown on the maps of Siberia, though field descriptions stressed that the soils are "weakly podzolized," or even "nonpodzolized." Also, bleached eluvial horizons typical of acid Podzolic soils were sometimes confused with bleached eluvial horizons typical of Solod soils and some solonetzes with alkaline reaction under the bleached horizon or even within it. This situation continued until the 1950s. In 1952, I.P. Gerasimov clearly stated for the first time that the soils under Yakutian larch taiga are highly specific and should not be "mixed up" with podzolic soils. Instead, he suggested the terms Palevye (Pale) soils and Solodic Palevye soils. This was in line with findings of V.G. Zol'nikov, a long-term leader in the study of soils of Western Yakutia, whose works in the 1940s-1960s shaped the carcass of our knowledge about this region.

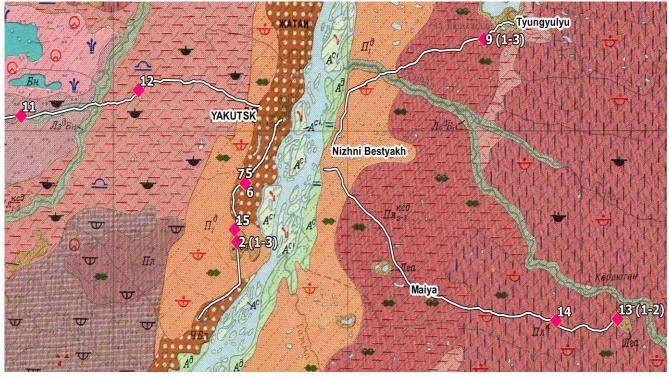
In the 1950s–1980s, active soil surveys were performed in Central Yakutia. Salt-affected soils were studied in detail by L.G. Elovskaya and A.K. Konorovskii; soil temperature regimes were investigated by D.D. Savvinov. On the maps compiled in the 1960s, podzolic (slightly podzolic) soils remained only on terrace sands. The entire territory was separated as a specific cold continental region of "taiga frozen" (taiga permafrost-affected) soils. Actually, under this name, quite different soils could be described. Under taiga vegetation in permafrost regions, both well-drained mesomorphic and poorly drained hydromorphic soils can develop in dependence on the soil texture and general drainage pattern. The name Palevye soils was applied mostly to mesomorphic soils. On the maps compiled in the 1970s and later, Palevye soils represent the major group of soils types under taiga vegetation in Central Yakutia. However, their classification position and their diagnostic features remain uncertain up to now. In fact, in Russian soil science, there are two concepts of Palevye soils. Initially, these soils were described by V.G. Zol'nikov on calcareous loamy substrates and called "Soddy Forest Palevye soils." The presence of some amount of calcium carbonates in Palevye soils is considered their characteristic feature by L.G.Elovskaya; this is also a diagnostic feature of Palevye soils as distinguished in the new Russian soil classification

21

system (2004). A somewhat different and more general concept of Palevye soils was suggested V.G.Zol'nikov, E.N. Ivanova, and E.M. Naumov (1974) and developed by Sokolov (1986). According to it, the presence of carbonates is not a diagnostic feature of Palevye soils. It is taken into account at a lower taxonomic level in the division of Palevye soils into noncalcareous (typical), calcareous, podzolized, solodic, and other subtypes (or types). This approach was partly realized on the Soil Map of the Russian Federation (1:2.5 M, 1988) and on separate sheets of the State Soil Map (1:1 M). According to Sokolov et al (1982, 2004), Palevye soils are the soils shaped by the processes of in situ alteration of parent material with the formation of autochthonous thin iron films of iron-bearing minerals (rubification) in the B horizon and specific structuring. The amount of precipitation is insufficient for the development of leaching of bases and eluvial-illuvial redistribution of substances in the soil profiles. The character of vegetation (taiga or tundra) does not favor the development of deep humus horizons of the chernozemic type (though the development of gray-humus horizons is possible). The soil texture and the soil water content before freezing do not favor the activity of cryoturbation (except for sorting of coarse rock fragments) and frost heave. The soil is characterized by a monotonous pale yellow-brown color of the central Bm (Bw) Cambic horizon with cryogenic ooidal structuring, if developed from fine-earth sediments, or by the Bm horizon without illuvial coatings on rock fragments and gravels, if developed from the hardrock residuum. Such soils are developed under subarid to arid cold continental conditions in the permafrost zone. Their taxonomic position in the Russian system is above the type level. The division at the type level is based on superimposed processes specified by the local factors: cryoturbation (heavytextured soils with shallow permafrost; very cold climate); gleyzation (increased hydromorphism); podzolization (quartz-rich materials, more humid climate conditions); ferrugination (abundance of weatherable minerals); solodization (presence of sodium); carbonate accumulation (presence of calcium carbonates with their migration and precipitation in dispersed forms); humus accumulation (rich herbaceous vegetation at the taiga-steppe interface); etc.

In the study area (Fig. 15), Palevye soils (except for Podzolized Palevye soils) are developed from sediments that contain some amounts of calcium carbonates and soluble salts. Effervescence is usually observed in the middle-profile horizons. Combinations of typical and solodic (with a bleached and clay-depleted) Palevye soils are common (Profiles 2, 14). Soils on terrace sands are only slightly podzolized and may contain stagnic features because of their slow thawing, when the frost table retains moisture in the soil profile and allows the development of redoximorphic processes (Profile 15). Soils of alas depression (profile 9 (1-3)) are an example of concentric soil cover patterns and illustrate evolution of alas sediments and soils upon lake drying. Soils at the bottom of a vast alas (Profile 13) illustrate initial stages of pedogenesis on saline and alkaline substrates. Increased hydromorphism and cryoturbation can be seen in Profiles 11 and 12.

22



Symbol	Soil	Symbol	Soil
4 4	Mucky gley taiga permafrost-affected	ר יו <sup>ר</sup> ער	Salt-affected Alluvial
П1-2	Slightly and moderately podzolized (shallow-podzolized)	S	Small-area soil combinations
	Soddy slightly podzolized (shallow- podzolized)	ЧВл	Chernozems, meadow chernozems (incl. saline), solonetzes, meadow-bog
Пл	Palevye (typical taiga permafrost- affected)	Лга 🖝	Meadow chernozems (incl. saline), solonetzes, solonchaks, sapropel (alas)
Пл <sup>оп</sup> Ф	Podzolized Palevye (podzolized taiga permafrost-affected)	**	Meadow chernozems solodic, solonetzes, solods, palevye calcareous
Пл <sup>кс</sup> 🛨	Calcareous gray Palevye (residual- meadow Palevye)	Лг <sup>д</sup> Бн	Soddy meadow, soddy meadow gleyed, peat swampy (lowmoors)
Плінсд 🕁	Slightly solodic calcareous Palevye (Palevye slightly solodic)	Soi	l texture and parent materials
Пл ксд	Slightly and moderately solodic Palevye		Sandy loamy and silty loamy on ancient lacustrine-alluvial deposits
Пл23	Moderately and strongly solodic Palevye		Sandy loamy and loamy sandy on ancient lacustrine-alluvial deposits
	Calcareous strongly solodic Palevye		Sandy on ancient alluvial deposits
Бн 🖞	Peat and Peat Gley of lowmoors		Silt loamy and, rarely loamy sandy on colluvium of sandstone and slates
A <sup>c</sup> ' =	Alluvial stratified weakly developed		Sandy loamy and loamy sandy on colluvium of sandstone
A <sup>∂</sup>	Soddy Alluvial		Frequent alteration of texture (sands, loams, clays)

Fig. 15. Soils of Central Yakutia (State Soil Map, 1:1 M scale; map sheet P-52 (Yakutsk), 1988).

Highly complicated soil patterns related to the development of thermokarst can be seen in Profile 2 (1-3). Combinations of dark-colored (chernozem-like) and solonetzic pedogeneses on the first terrace of the Lena River are shown in Profiles 5-7. The complexity of soil cover patterns in such areas is illustrated by the following schematic soil map.



Fig. 16. Detailed soil map of a key site on the floodplain and low terrace (area of profiles 5, 6, 7). Soils and vegetation: (1) meadow-swampy (sedge-reed and sedge meadows); (2) soddy meadow, often solonchakous (forb-grassy and iris meadows); (3) meadow-chernozemic solonchakous and solonetzic (grassy-sedge steppe); (4) meadow-chernozemic solonchakous and moderately to strongly solonetzic with spots of true solonetzes (wormwood-sedge and bluegrass-sedge steppe); (5) meadow-chernozemic solonetzic and solonchakous solonetzes (20%); (6) meadow-chernozemic solonetzic and solonchaks (10%); (7) meadow-chernozemic slightly solonetzic (grass-forb meadows with sedges and feather grass); (8) solonchaks and solonchakous solonetzes (halophytes); (9) meadow-chernozemic solonetzic, solonchaks and solonchakous solinetzes (10°); (10) sandy nonpodzolized permafrost-affected (herbaceous pine stands); (11) soddy floodplain soils, often solonchakous, with solonchak spots (forb-grassy steppe meadows); (12) floodplain layered alluvial soils (willow thickets, horsetail meadows); and (13) soddy floodplain soils, partly solonchakous (forb-grassy meadows) (Elovskaya et al., 1966).

### ALAS PHENOMEN: SPECIFIC FEATURES, GENESIS, AND DYNAMICS

Thermokarst depressions are the main form of mesotopography complicating plain terrace surfaces. The evolution of alases and their soils is discussed in detail in the recent monograph by Desyatkin (2008). They appeared in the Early Holocene, and their active development took place in the Holocene climatic optimum. The modern period of climate warming coupled with anthropogenic disturbances of vegetation favors the development of new alases (Fig. 17).



Fig. 17. Recent dynamics of alases at the Yukachi key site near the settlement of Maiya, 50 km to the southeast of Yakutsk.

In 1980–2012, the area of recent thermokarst lakes at this site increased by more than four times. The development of alases proceeds in several stages (Fig. 18).

Alases appear due to penetration of seasonal thawing to the upper layers of the Ice Complex with massive syngenetic ice wedges (normally, at a depth of 3-5 m). Ice melting initiates small surface subsidence with the formation of rounded mounds of up to 1 m in height and several meters in diameter (the Bylar stage). Progressive melting of the ground ice results in the development of small lakes and the death of tree vegetation around their banks (the Dyuedya stage). Then, when the major part of ground ice is molten, typical thermokarst lake of rounded shape appear (the Tyympy stage). Under arid conditions, these lakes are partly dried, and meadow vegetation appears on their banks. This is a mature alas.



Fig. 18. Stages of alas development: (a) Bylar, (b) Dyedya, (c) Tympy, (d) mature alas, (e) drying of alas lake and freezing of talik zone under the lake, the beginning of bulgunnyakh (pingo) formation and (f) bulgunnyakh.

The development of alases is accompanied by considerable transformation of parent materials and soils. At the first stages, fallen trees from the banks enrich the sediments with coarse organic material; bank erosion leads to the accumulation of the eroded fine earth. Then, under mature alas, bottom sediments enriched in the organic matter (lacustrine deposits, LD) accumulate in the alas. After partial drying of the lake, the upper horizons grow upward owing to peat (T) accumulation (T/LD) (Fig. 19). The deposits formed in thermokarst depressions drastically differ from the main surface.




Fig. 19. Scheme of transformation of the parent material upon the alas formation.

Thus, the subaqual stage of sedimentation is replaced by the superaqual stage under swamps, then wet meadows, and then dry meadows. Alases represent valuable agricultural areas used for hay production. It is interesting that, once appeared, alas depression devoid of forest vegetation are preserved for indefinitely long time being subjected to cyclic rejuvenation related to the dynamics of the lakes; normally alases are completely filled with lakes once or twice a century, and they are completely dried with the same periodicity. The formation of new ice bodies under alases takes place under the impact of water migration to the freezing front that appears after drying of the lake and changes in the surface heat exchange. Cryostatic pressures cause the development of bulgunnyakhs.

Alas depressions are also "concentrators" of salts; the formation of solonchaks is common in them, though these soils usually occupy relatively narrow belts around the lakes.

## AGRICULTURE AND OTHER ANTHROPOGENIC ACTIVITY IN CENTRAL YAKUTIA

According to official data on January 1, 2012, the total area of agricultural land in Yakutia comprised 21802.8 thousand ha. Of this area, the land really used in agriculture was 885.6 thousand ha (4.16%), including 93.9 thousand ha of cropland, 482.5 thousand ha of hayfields, and 295.5 thousand ha of pastures (State Report..., 2012). A larger part of this land is in central and southwestern regions of the republic, the major producers of agricultural foodstuff. This are the regions with the major rural population; 89% of hayfields, 99% of cropland, 90% of cattle, and 80% of horses are concentrated in this region (Basharin, 1990).

A significant role in farming and cattle breeding e under the severe climatic conditions belongs to thermokarst ecosystems in the taiga zone. The anthropogenic loads on these "pseudoequilibrium" ecosystems has been increasing fro several centuries. First cattle breeders settled in the Lena valley at the end of the 13th century AD. The newcomers significantly modified the economy of the region, organized haymaking and pasturing systems, and created a unique center of cattle and horse breeding in the severe climate of northeastern Eurasia (Gogolev, 1993). From the 14th to the 17 centuries, the extensive anthropogenic influence of alas-taiga ecosystems predominated.

In the 17th century, with the advent of Russians, the anthropogenic loads on the local ecosystems increased considerably, and the structure of the agricultural economy changed. Farming practices were introduced (Safronov, 1961). Two-field rotation systems predominated. The major areas subjected to plowing were relatively warm floodplains and alases with fertile soils. Three-field rotation systems were introduced at the end of the 18th century with the aim to adapt local farming systems to spring and fall frosts. Agriculture based on cattle and horse breeding in combination with arable forming exerted more significant impact on alas-taiga ecosystems. At the beginning of the 20th century, changes in the botanic composition of meadow vegetation in alases with disappearance of some flora and fauna species became evident; many initially virgin meadow and forest plots were transformed into pastures and cropland (Desyatkin, 2004).

The new stage began in the 1920s with the mechanization of agriculture and creation of large agricultural enterprises (kolkhozes). The agricultural production in Yakutia significantly increased. In the 1950s, the density of rural population in many parts of the region exceeded optimum values for these fragile ecosystems, which meant a significant increase in agricultural loads on them and a considerable reduction of forested areas with extensive land plowing. The whole structure of land use changed. The destruction of forest vegetation changed the water balance of alas-taiga ecosystems (Desyatkin, 2008). The input of water into alases and local rivers from the adjacent forested areas decreased. In many areas, croplands suffered from severe water deficit. The productivity of alas meadows and hayfields also decreased.

28

It should be noted that arable farming is much more harmful to alas ecosystems than cattle breeding; it is accompanied by their radical transformation with the development of diverse degradation processes.

Statistical data indicate that up to 30% of arable fields in Yakutia are subjected to salinization. Overgrazing resulted in degradation of vegetation on about 40% of meadows (230 thousand ha). Incompetent application of mineral fertilizers under conditions of the cold climate with a short period of biological activity and their improper storage cause the environmental pollution and the contamination of agricultural produce.

In the recent years, the problem of considerable recreation loads on ecosystems around Yakutsk has aggravated.

## PART II SOILS OF CENTRAL SAKHA (YAKUTIA)

#### **METHODS OF STUDY**

The routine macromorphological procedure was used for soil description. The profiles were described by S.Goryachkin, E.Zazovskaya with consultations of R.Desyatkin, D.Konyushkov, P.Krasilnikov and also with a help of N.Mergelov, who tuned Russian description to standards of Guidelines for soil description (2006). Besides symbols of master horizons (FAO system), the more informative Russian system was also used for symbols of soil horizons. We included also symbols that were not used in the Russian classification system – "LD" for the horizons formed on lacustrine sediments (suggested by R.Desyatkin) and "**pyr"-** for horizons with a lot of pyrogenic charcoals. All the profiles were correlated with WRB (2006 with improvements of 2007), Russian Classification system (Shishov et al., 2004; Field guide, 2008) and Soil Taxonomy (Keys to Soil Taxonomy, 2010).

#### **Methods of Chemical Analyses**

The chemical analyses were carried out in laboratories of Institute of Geography, Russian Academy of Sciences, Moscow, Karelian Scientific Centre, Petrozavodsk (carbon and clay mineralogy), ecoanalytical laboratory of Komi Scietific Centre, Syktyvkar (CEC and exchangeable bases). Bulk chemical analyses were done in Dokuchaev Soil Science Institute, Moscow. The analyses were mainly conducted in accordance with FAO procedures (van Reeuwijk, 2002).

**pH** values were measured in the suspension with soil to  $H_2O$  (or 1 M KCl) ratio 1:2,5 with shaking for 2 hours or once mixing by hand and standing for 30 min (pH<sub>H2O</sub>) or standing for 18-20 hours with mixing occasionally (pH<sub>KCl</sub>). pH values were measured potentiometrically.

#### Total organic carbon.

*Dry combustion.* C was determined with an Elemental Analyser (Vario Max) on dried and ground samples. Samples are burned to CO2 and CO2 are quantified by a TCD.

*Wet combustion.* The Turin's procedure of organic carbon determining is similar to the Walkley-Black procedure. This involves a wet combustion of the organic matter with a 1:1 mixture of 0,14 M  $K_2Cr_2O_7$  and concentrated  $H_2SO_4$  at  $150^0$  C for 20 min and titration with ferrous sulphate solution or measurement on spectrometry SPECOL 211 at 590 nm

#### Carbonates

Carbonates were determined by method after Kozlovsky. The procedure includes a treatment with 2M solution of hydrochloric acid. The evolved CO<sub>2</sub> is trapped in 0,4 M NaOH. Then in a test-tube with NaOH add saturated BaCl<sub>2</sub> solution and residual alkali is titrated with 0,2 M HCl.

#### Dithionite extractable iron (Mehra& Jackson procedure).

The samples were heated in a complexing buffer of sodium citrate/bicarbonate with 1:100 soil to solution ratio to which solid sodium dithionite were added as a reducing agent. The aliquots of extracts were coloured with sulphosalicylic acid at pH about 9. Measurements were conducted with spectrometer SPECOL 211 at 420 nm.

#### Acid oxalate extractable iron and aluminium.

The samples were shaken with a complexing acid ammonium oxalate solution for 2 hours with soil to solution ratio 1:100. Fe in the extract was determined colorimetrically with sulphosalycylic acid. Al was coloured with aluminon at pH about 4.4.

### Soluble salts.

Soluble salts in soils were determined by measuring the cations and anions in water extracts with 1:5 soil to  $H_2O$  ratio. *The salinity of the soil* is assessed by the electrical conductivity (EC) of the extract. For the samples with high EC there was measured the EC in 1:2.5 soil to H2O ratio (EC<sub>2.5</sub>) and the EC of saturated extract (EC<sub>SE</sub>) was calculated by the formula

#### EC<sub>SE</sub>= 250\*EC<sub>2.5</sub>/WC<sub>SE</sub> (FAO, 2006).

The values for the water content of saturated extract  $WC_{SE}$  were taken from the table (FAO, 2006). It takes into account the texture and organic carbon content.

*Concentrations of easily soluble cations* were determined with the use of AAS (Ca, Mg) and FES (Na, K). *Carbonate and bicarbonate* (alkalinity) are determined by potentiometric titration of the extract with HCl at pH 8.4 and 4.4 respectively. *Chloride* is titrated with 0,02 M AgNO<sub>3</sub> at the presence of K<sub>2</sub>CrO<sub>4</sub>. As the water extracts were the darkly coloured, the aliquots of water extracts were dried by boiling, burnt and then dissolved in hot water. *Sulphate* is titrated by BaCl<sub>2</sub> solution.

#### Particle size analysis.

The procedure is applied to the fine earth (<2 mm). After oxidation of organic matter by  $H_2O_2$ , removal of carbonates by HCl and shaking with dispersing agent (NaPO<sub>3</sub>+ Na<sub>2</sub>CO<sub>3</sub>) the sand is separated from other fractions with a 63 µm sieve. The clay (<2 µm) and silt fractions (2-63 µm) are determined by pipette method (Reeuwijk, 2002).

#### Cation exchange capacity and exchangeable bases.

The determination of the cation exchange capacity and exchangeable bases content was conducted in accordance with the methodological guidance of «Procedures for Soil Analyses» (van Reeuwijk, 2002) - ammonium acetate method, using a programmable mechanical vacuum extractor (Model 24VE). In the non-carbonate, non-saline soil samples the exchangeable bases were displaced by 1M NH4OAc solution (pH 7.0), sample weight of mineral specimens - 2.5 g, and that of organic one - 1 g. In saline carbonate and calcareous soils the procedure of the previous washing of samples with 80% ethanol was

performed. Then exchange bases were displaced by a solution of 1M NH4OAc (pH 8.2), the cation exchange capacity (CEC) was determined using a solution of 0.9 M NaOAc (pH 8.2). The concentration of Ca<sup>2+</sup>, Mg<sup>2+</sup>, K<sup>+</sup>, Na<sup>+</sup> in solution was measured using atomic emission spectrometer with inductively coupled plasma Spectro CirosCCD (Germany, Spectro Analytical Instruments GmbH).

In calcareous and saline soils the determination of cation exchange capacity and exchangeable bases was also conducted using silver thiourea method (pH of the soil, without buffering) (van Reeuwijk, 2002). The measurement of the bases concentration was performed using atomic emission spectrometry as it was mentioned above.

To determine the standard cation exchange capacity in carbonate and saline soils there was also used the Bobko-Askinazi method The method is based on the displacement of exchangeable cations in buffer solution BaCl2-Ba (SH3COO)<sub>2</sub>, pH 6.5 after prior removal of soil carbonates, and soluble salts by treating of the soil samples by 0.05 n. solution of HCl. CEC is valued by the number of barium ions, which is determined by the difference between the number of mmols of equivalents added to the soil saturated with barium, 0.05 n. H<sub>2</sub>SO<sub>4</sub> and equivalents of mmols of the acid remaining after the interaction with the soil.

#### **Clay mineralogy**

The clay fractions for mineralogical analysis were extracted from several soil horizons. Before the procedure the pedogenic carbonates have been removed by washing with 9% aceitic acid. No treatments for removing organic matter or iron (hydr)oxides were done in order to protect fragile clay minerals from possible dissolution. The obtained clays were saturated with Ca and then used for preparing oriented samples for X-ray diffraction studies. Each sample was analyzed in air-dried state, after heating to 550°C, and after saturation with glycerol.

The x-ray diffractograms were obtained using a Thermo Scientific ARL X'TRA Powder Diffractometer. The parameters of the analysis were: I = 35 mA, U = 40 kV, the lag was 0.04°, the range  $2\Theta$  was 2-32°, the radiation was Cu<sub>Ka</sub>, t=1 second; the diffractometer was equipped with a Peltier cooled Si(Li) solid state detector.

## **DAY 1.**

### Vilyui road. Cambic Turbic Cryosol. Profile 11.

This is the "zonal" Typic Pale soil for the Central Sakha (Yakutia). A lot of such kind of profiles can be found in the region including the close vicinities of Yakutsk. This remote site was chosen for two reasons. The parent material in this place has grayish color and the cambic horizon is better manifested than in loess-like yellow brown materials near the city. The participants of the field workshop can observe vast territories of high old Lena terraces with lower ice-content substrates covered by larch taiga and bogs.

63,5 kı represe	n of the Vi	-15 years-old l	8" H~220 m s right side. Larch forest affected by ground fires, undergro birch, cranberry, mosses, 100% projective cover. Hummoch	
0	0	+1-0	yellowish brown, low degree of decomposition, moist, fresh leaves of birch, larch needles, remnants of grass and shrubs, boundary - clear distinctness, smooth topography	WRB Cambic Turbic Cryosol
A	AYpir	0-10(17)	10 YR 3/1 brownish black, slightly hard, moist, silt loam, granular with worm-casts structure, many roots, charcoals of different sizes are all over the horizon, individual earthworms, fragments of weakly decomposed organic matter not related to the mineral material, numerous fungal hyphae at the top of horizon; boundary - clear distinctness, wavy topography.	(Episiltic, Hypereutric) Soil Taxonomy Typic Haploturbel
Bw@	BPL@	10(17)-33	10 YR 4/3 dull yellowish brown, slightly hard, silt loam, moist, platy fine granular structure, common roots, fragments of the overlying horizon included due to cryoturbation (10%), weak HCL induced effervescence from the depth of 25 cm, boundary - clear distinctness, wavy topography	Russian Палевая типичная криотурби- рованная
Bk	BCca	33-65	2.5Y 4/3 olive; slightly hard, moist, silt loam, platy fine granular structure, effervescence when reacted with HCL, at 65 cm depth - separate allocation of highly carbonated material in a form of 4x8 cm spots, common roots, some places along the edges of the structural units are covered by brownish products of root decomposition (in a form of films); boundary - gradual distinctness, wavy topography	Pale typic cryoturbic
2BC	2BC	65-90(120)	10 YR 5/4 dull yellowish brown, difference from the previous horizon - the absence of effervescence, higher sand (sandy loam) and lower root content, at 80 cm depth - separate allocation of highly carbonated material in a form of 4x8 cm spots; boundary – abrupt distinctness, irregular (wedge-shaped) topography	
3Cf	⊥D	90(120)- 150	2.5Y 6/3 dull yellowish gray, medium sand, the fragments of the upper horizon are included, 150 cm - permafrost	

### Micromorphology.

The substantial difference in mineralogical composition of the coarse fraction is not revealed within the profile. The dominated minerals are quartz, feldspar - plagioclase and potassium feldspars, quite a lot of grains of muscovite and biotite, amphibole and epidote grains are also found. Mineral grains are angular and subangular.

C/f-related distributionpattern is open porphyric staying constant along the profile.

A - 0-10 cm Non-uniform in color: there are light gray-yellow, light and dark brownish-gray (almost black) microzones, which is defined by different intensity of clay humus content ina micromass and an abundance of brown highly decomposed plant tissues assimilated of soil mass. It is characterized by a high prevalence of inter-aggregate porosity and complex crumb (related to excrements) and platy microstructure. Horizon feature is the abundance of excrements of soil microfauna –<u>Enchytraeus</u>, *Collembola, Oribatidaes* and other primary decomposers of plant tissues (Fig. 1a). Organic matter is represented by: plant residues of different size and decomposition stages, numerous small fragments of carbonized tissue both in pores, and in intrapedal mass. Hyphae and fungal sclerotia are associated to microzones including largest fragments of plant tissues. The dark gray colored areas have clay-humus micromass and undifferentiated b-fabric, the brownish-yellow areas are characterized by randomly arranged speckles of oriented clay: stipple-speckled b-fabric (Fig. 1b). There are discontinuous clay coatings around some coarse mineral grains, even around those located in pores. Numerous diatom skeletons and phytoliths were observed in a fine silt fraction.

Bw@ - 10-17(25)cm Light brownish-yellow, highly porous material with a predominance of interaggregate pores and well-pronounced crumb structure, there is a high content of mesofauna excrementsin some microzones (Fig. 1c). The organic material is dominated by small fragments of plant residues, fungal hyphae also occur. The large number of phytoliths was detected. Pores are characterized by loose, silt infillingscomposed of silicate minerals wich have discuntinuous thin clay coatings. Micromass isclayey with a stipple-speckled and porostriated b-fabric (Fig. 1d). Probably some of the thin clay coatingsare the stress-cutanswhich surrounds spheroidal aggregates with sharp edges. The small ferruginous nodules with areas of intensive ferruginization around them occur among the pedofeatures. Bw@ - (25-33cm). The color of the matrix is similar to the overlying horizon, but the character and composition of the fine material changed. In addition to crumb microstructure of some microzones, there are lenticular and platy aggregates with subparallel distribution within the cracks. Micromass iscarbonaceous-clayey, b-fabric is calcitic speckled crystallitic and porostriated (Fig. 1e). Carbonate pedofeatures occur here. These are small loose and dense nodules, some onesare composed of acicular calcite (Fig. 1f). Probably these pedofeatures are composed of calcium oxalate (whewellite). Organic matter is represented by ferruginous reddish plant tissues. Besides lenticular aggreagatesthere was a large number of globular and ellipsoid coprolites in some areas (Fig. 1g).

34

Compared with the overlying horizon the clay coatingsaroundsand grains are betterexpressed. The ironmanganese dendritic forms were also found locally.

**Bk** - (33-60 cm) It is lighter and more compacted than the overlying horizon. Material is heterogeneous in respect to the degree of pedality: there are densely packed microzones with weakly developped pedality, and higly biologically altered zones with well-developped pedality (Fig. 1h). Small fragments of higly altered plant tissuesprevailamong the organic matter, small carboniferous particles also occur. Micromass is clayey-carbonaceous, b-fabric is mostly calcitic speckled crystallitic in individual microzones it is granular (ooid).

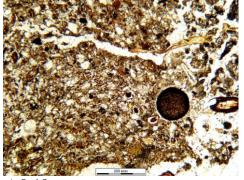
**Conclusion**. At the micro level, it was found that the profile 11is characterized by active contemporary biogenic processing of the groudmass on the whole studied depth of the profile, which was not described at the macro level. All horizons in some microzones reveal cryogenic microstructure –the platy one (0-10 cm) and the lenticular one (below 10 cm). These cryogenic aggregates incorporate numerous fragments of plant tissues and excrements of soil mesofauna. Strongly altered brownish plant residues prevail in the composition of the organic matter. There are also few carbonized and ferruginized root residues. Granostriated b-fabric - granular aggregates surrounded by thin clay coatings (stress cutans) - is observed in the top horizons. There are loose silty ifilling composed of silicate grains surrounded by thin clay coatings in pore space around the granular aggregates.

Horizon	Depth, cm	Bulk density	Sand >0,063	Silt 0,063-0,002	Clay <0,002
0	1-0	-	-	-	-
А	0-10(17)	0,72	14,24	61,42	24,34
Bw@	10(17)-25	1,41	19,87	55,51	24,62
Bw@	25-33	1,47	18,86	66,16	14,98
Bk	33-65	1,40	31,83	53,45	14,72
2BC	65-90(120)	-	66,42	28,42	5,16
3Cf	90(120)-150	-	95,03	2,23	2,74

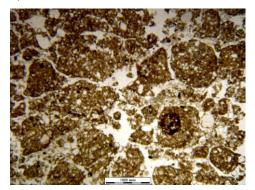
**Particle-size distribution** 

Bulk chemical composition, % in ignited soil


Horizon	Depth, cm	Na <sub>2</sub> O	MgO	Al <sub>2</sub> O <sub>3</sub>	SiO <sub>2</sub>	<b>P</b> <sub>2</sub> <b>O</b> <sub>5</sub>	SO <sub>3</sub>	Cl	K <sub>2</sub> O	CaO	TiO <sub>2</sub>	MnO	Fe <sub>2</sub> O <sub>3</sub>
А	0- 10(17)	1,40	1,54	12,78	54,74	0,12	0,21	0,02	1,93	2,48	0,61	0,07	4,12
Bw@	10(17)- 25	1,64	1,88	12,88	59,98	0,05	0,11	0,01	2,16	1,64	0,64	0,06	4,60
Bw@	25-33	1,86	2,25	16,86	62,34	0,05	0,12	0,02	2,33	1,87	0,72	0,06	4,56
Bk	33-65	1,68	2,36	15,18	57,76	0,13	0,15	0,02	2,28	3,15	0,66	0,06	4,28
2BC	65- 90(120)	1,73	1,67	15,28	62,88	0,12	0,14	0,03	2,32	1,97	0,64	0,04	2,86



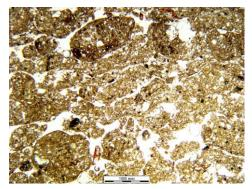
a) 0-10 cm




c) 10-17 cm




e) 25-33 cm




g) 25-33 cm



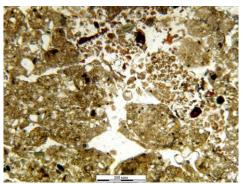
b) 0-10 cm



d) 10-17 cm



f) 25-33 cm



h) 33-60 cm

Fig. 1. Microfeatures of horizons in Cambic Turbic Cryosols, prof. 11 (a-h):

a) platy aggregates, assimilated small fragments of plant tissues, sclerotium and numerous excrements (right zone) (PPL); b) the same as isotropic clay-humus micromass (XPL); c) crumb structure, ellipsoidal excrements, silty infillings in pores (PPL); d) granular aggregate surrounded with clay-ferruginous thin stress-coating, silty infillings in pores (XPL); e) granular aggregates with carbonate-clay micromass, small calcareous nodules (XPL); f) different in density and shape of the boundary carbonate pedofeatures, the abundance of mica platelets (XPL); g) lenticular granular units with different contents of clay-humus fine material (PPL); h) compacted material with granular structure, loose infilling composed of excrements (PPL).



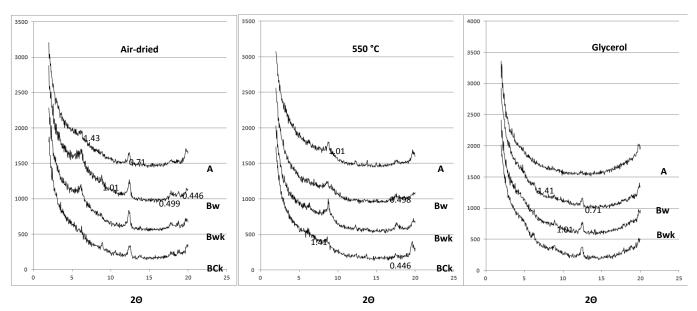
#### Pedogenesis and classification

This is a soil with pronounced cryogenic features both on macro- and microlevel and with typical biogenic process of forest soils. In spite of low initial content of calcite this soil has neutral and alkaline reaction in the upper calcite-free horizons. It is typical for the ultracontinental areas because of semihumid climates and periodical upward migration of calcite to the freezing front in autumn time. The slight mineral change (illite transformation, ferrugination of mineral mass and organic residuals) and well-pronounced pedotransformation of the structure prove the cambic horizon in this profile and together with permafrost table at 150 cm and pronounced cryoturbations make the correlation of this profile easy in WRB -Cambic Turbic Cryosol (Hypereutric, Siltic). Typic Haploturbel in Soil Taxonomy do not show the specificity of this soil as it is the same name with the soils of Antarctic and humid tundra areas – no Eutric Cambiturbels in ST.

Horizon	Depth, cm	pH H2O	pH KCl	EC, dS/m	C wetcomb., %	C drycomb., %	Loss on ignition, %	Fe <sub>2</sub> O <sub>3</sub> d (Mehra- Jackson)	Fe <sub>2</sub> O <sub>3</sub> 0 (Tamm)	Fe <sub>2</sub> O <sub>3</sub> total	Al <sub>2</sub> O <sub>3</sub> d (Mehra- Jackson)
0	1-0	6,85	6,10		-	-	55,82	-	-	-	-
А	0-10(17)	7,35	6,55	0,09	5,10	6,65	15,14	1,01	0,30	4,12	0,24
Bw@	10(17)- 25	7,70	6,55	0,04	0,41	0,48	-	1,00	0,23	4,60	0,24
Bw@	25-33	8,85	7,55	0,09	0,64	1,24	-	1,10	0,16	4,56	0,22
Bk	33-65	9,00	7,75	0,10	0,29	0,48	-	0,76	0,14	4,28	0,21
2BC	65- 90(120)	9,25	7,75	0,06	0,25	0,30	-	-	-	2,86	-
3Cf	90(120)- 150	8,55	7,00	0,03	0,04	0,10	-	-	-	-	-

### Cation exchange capacity and exchangeable bases

	-			NH4	OAC					A	gTU			BaCl2	
			Base	es, cmo	l/kg		ana		Bas	ses, cmo	ol/kg		DODO		~
Hori- zon	Depth, cm	Ca <sup>2+</sup>	Mg <sup>2+</sup>	K+	Na+	Sum	CEC cmol/ kg	Ca <sup>2+</sup>	Mg <sup>2+</sup>	K+	Na+	Sum	ECEC, cmol/ kg	CEC mmol/ 100g	CaCO <sub>3</sub>
А	0-10(17)	28,06	10,29	0,66	0,26	39,27	27,18	23,85	9,78	0,56	0,28	34,47	34,57	36,67	-
Bw@	10(17)-25	13,65	6,93	0,22	0,23	21,03	12,82	13,95	7,21	0,24	0,27	21,67	19,20	21,67	-
Bw@	25-33	16,18	7,52	0,27	0,36	24,34	12,53	14,94	6,38	0,24	0,38	21,95	22,11	19,17	0,36
Bk	33-65	18,51	7,09	0,28	0,19	26,07	10,06	18,55	6,47	0,21	0,20	25,44	20,71	19,17	1,55
2BC	65- 90(120)	6,46	3,55	0,17	0,10	10,27	6,13	5,63	3,27	0,16	0,08	9,14	8,15	12,50	0,14
3Cf	90(120)- 150	1,10	0,92	0,05	0,03	2,10	1,04	1,12	0,90	0,05	0,04	2,10	0,42	2,50	-



The profile 11 contained chlorite-vermiculite, kaolinite, and minor amount of illite in all the horizons, and also chlorite in the horizons Bwk and BCk. The presence of swelling components was detected in the BCk horizon. The pedogenesis seems to lead to the destruction of swelling minerals and to the transformation of chlorite to mixed-layered chlorite-vermiculite.

### Vilyui road. Turbic Cryosol Reductaquic. Profile 12.

This soil is typical for East Siberia where continuous permafrost is widespread.

Site 1	<b>Site 12</b> N62 <sup>0</sup> 04'21,4" E129 <sup>0</sup> 06'34,5" H~231 m									
36 kr	n of the Vil	yui tract, 20 m	to the north from the road							
Larch	n forest, in t	he undergrowt	h - ledum, dwarf birch, cranberry, blueberry, green mosses							
0	0	+7-0	10 YR 2/2 brownish black	WRB						
			litter with low peat content, low to moderate	Turbic						
			decomposition degree of mosses, shrubs, larch needles	Cryosol						
			residues, individual fungi hyphae, many roots, boundary	(Hypereutric,						
	- clear distinctness, wavy topography         Reductaquic,									
AO										
	mixture of mineral material and organic matter with									
	strong degree of decomposition, many roots, boundary – Soil									
			abrupt distinctness, irregular topography with pockets of	Taxonomy						
			cryoturbation origin	Psammentic						
Bg	Bg@	4-23	10 YR 5/4 dull yellowish brown, with many brown	Aquiturbels						
			(7.5YR 4/6) mottles							
			soft consistence, moist, medium sand, fragments of the	Russian						
			upper horizon, boundary – clear distinctness, wavy	Глеезем						
			topography	мерзлотный						
Crf	⊥G	23-90	5 Y $5/2$ grayish olive with many very dark reddish	Gleyzem						
			brown (2.5YR 2.5/4) and dull reddish brown (5YR 4/4)	permafrost						
			mottles,							
			wet, water from 50 cm depth, medium to coarse sand,							
			5YR 4/4 mottles consist of sandy loam, few roots,							
			permafrost from 90 cm depth							
D. 4.	la siza dist		·	•						

#### Particle-size distribution

Horizon	Depth, cm	Bulk density	Sand >0,063	Silt 0,063-0,002	Clay <0,002
0	7-0	-	-	-	-
AO	0-4	0,72	-	-	-
Bg	4-23	1,46	95,29	2,43	2,28
Crf	23-90	-	97,49	0,53	1,98

### Analytical data


Horizon	Depth, cm	pH H2O	pH KCl	EC, dS/m	C wetcomb., %	C drycomb., %	Loss on ignition, %	Fe <sub>2</sub> O <sub>3</sub> d (Mehra- Jackson)	Fe <sub>2</sub> O <sub>3</sub> 0 (Tamm)	Fe <sub>2</sub> O <sub>3</sub> total	Al <sub>2</sub> O <sub>3</sub> d (Mehra- Jackson)
0	7-0	6,45	5,05	-	-	-	53,98	-	-	-	-
AO	0-4	5,65	4,35	0,03	5,63	6,59	20,47	1,48	0,60	3,54	0,16
Bg	4-23	5,65	4,00	0,02	0,13	0,17	-	0,44	0,25	1,46	0,03
Crf	23-90	6,65	4,80	0,02	0,09	0,15	-	0,08	0,06	1,07	0,09

### Bulk chemical composition, % in ignited soil

Horizon	Depth, cm	Na <sub>2</sub> O	MgO	Al <sub>2</sub> O <sub>3</sub>	SiO <sub>2</sub>	P <sub>2</sub> O <sub>5</sub>	SO <sub>3</sub>	Cl	K <sub>2</sub> O	CaO	TiO <sub>2</sub>	MnO	Fe <sub>2</sub> O <sub>3</sub>
AO	0 - 4	0,95	0,40	6,29	48,35	0,32	0,59	0,05	1,24	2,48	0,25	1,14	3,54
Bg	423	2,09	0,33	10,20	73,78	0,02	0,15	0,02	2,02	1,17	0,17	0,02	1,46
Crf	23 - 90	3,20	3,37	14,13	63,07	0,17	0,13	0,09	2,73	3,94	0,23	0,02	1,07

				NH4	<i>IOAC</i>		-				
			Bases, cmol/kg								
Hori- zon	Depth, cm	Ca <sup>2+</sup>	Mg <sup>2+</sup>	K+	Na+	Sum	CEC cmol/ kg				
AO	0 - 4	10,10	1,61	0,54	0,19	12,45	28,52				
Bg	4-23	0,75	0,19	0,00	0,03	0,96	1,45				
Crf	23 - 90	0,70	0,29	0,00	0,02	1,01	0,81				

#### Cation exchange capacity and exchangeable bases



#### **Pedogenesis and Soil Classification**

This soil is formed on sandy material with well-pronounced overmoistening which results in formation of litter and raw-humus horizons which are very effective to keep the permafrost table shallow. So, the main feature of this soil is redoximorphism and cryoturbations. As for classification the Soil Taxonomy reflects all main characteristics of this soil in the name of its group – Psammentic Aquiturbels. The WRB recognizes the main characteristic of this soil – redoximorphism as a suffix qualifier and that is not adequate. It is strange that we have both Stagnic and Gleyic qualifiers as the prefix ones and Reductaquic qualifier as a suffix one. The specific feature distinguishing this ultracontinental soil from the soils with similar profiles of other permafrost regions is high basic saturation in spite of calcite-free sandy parent material. In Russian classification the strong reduction seeing from a profile is more important that the presence of permafrost. That is why this profile is correlated as Gleyzem permafrost cryoturbated.

#### Sand hills near Tabaga. Haplic Stagnosol Arenic Turbic. Profile 15.

This soil is characteristic for Sakha (Yakutian) soils formed on sandy materials under pine forests.

**Site 15** N61<sup>0</sup>50'14,9" E129<sup>0</sup>31'18,8" To the south of Yakutsk, vicinities of Tabaga settlement, sandy depositions Pine forest with no ground vegetation, large number of pine needles, cones, small branches MAST<sub>50CM(2003-2010)</sub>=-0,77°C (Desyatkin et al., 2012)

MINDI	50CM(2003-201	<u>.0)</u> –-0,77 C	(Desyatkin et al., 2012)	
0	0	+1-0	Litter with low decomposition degree of OM	WRB
			(aeromorphic mor), consists of woody remnants and pine	Haplic
			needles	Stagnosol
А	AYao	0-4	10 YR 2/1 black	(Hypereutric
	pir		moist, mixture of sand grains and charcoal-like organic	Arenic, <u>Turbic</u> )
			remnants, spreadable organic material, boundary – abrupt	
			distinctness, wavy topography	Soil Taxonomy
Bh	BHe	4-9	Matrix 10YR 3/3 brownish black	Aquic
			Mottles 10YR 6/2 grayish yellow brown	Haplogelept
			loose consistence, moist, sand, many roots, not structured,	Or Typic
			boundary – clear distinctness, wavy topography	Gelaquent
Bg@	BMg@	9-30	Matrix 10 YR 5/6 yellowish brown	(No Gelipsam-
			Mottles 2.5Y 6/3 dull yellow	ments in ST)
			Stagnic horizon, distinct mottles, many roots, light	
			coloured sand near roots and in single lenses due to forest	Russian
			windfall, in the lower part of horizon on 2 sides of the pit	Подбур
			– inclusions of BHe material, boundary – clear	оподзоленный
			distinctness, wavy topography	глееватый
BCg	BCg	30-80	Matrix 10YR 5/4 dull yellowish brown	(крио)тур-
			Mottles 2.5 Y6/3 dull yellow	бированный
			Mottles boundaries 5YR 4/6 reddish brown	Podboor
			10-40 cm mottles on the general matrix, sand, moist,	podzolized
			loose consistence, weakly expressed layers, boundary –	gleyish
			clear distinctness, smooth topography	(cryo)turbated
Cg	С	80-120	2.5Y6/4 dull yellow	
			layered, medium sand, few roots	

#### **Particle-size distribution**

Horizon	Depth, cm	Bulk density	Sand >0,063	Silt 0,063-0,002	Clay <0,002
0	1-0	-	-	-	-
А	0-4	0,64	76,77	18,41	4,82
Bh	4-9	-	87,80	10,06	2,14
Bg@	9-30	1,61	92,49	4,61	2,90
BCg	30-80	1,55	91,48	4,54	3,98
Cg	80-120	-	95,70	1,62	2,68

#### Bulk chemical composition, %

Horizon	Depth, cm	Na <sub>2</sub> O	MgO	Al <sub>2</sub> O <sub>3</sub>	SiO <sub>2</sub>	P <sub>2</sub> O <sub>5</sub>	SO <sub>3</sub>	Cl	K <sub>2</sub> O	CaO	TiO <sub>2</sub>	MnO	Fe <sub>2</sub> O <sub>3</sub>
А	0 - 4	1,16	0,54	9,29	54,15	0,29	0,47	0,03	1,94	3,83	0,28	0,35	1,32
Bh	49	1,48	0,54	11,91	62,28	0,21	0,17	0,02	1,69	1,52	0,37	0,10	1,36
Bg@	930	1,95	0,47	11,32	73,90	0,06	0,16	0,02	1,90	0,79	0,20	0,01	0,78
BCg	30 - 80	1,61	0,67	12,75	69,26	0,08	0,16	0,02	2,06	1,07	0,22	0,01	1,21
Cg	80 - 120	1,96	0,62	12,25	73,43	0,06	0,18	0,02	2,22	1,12	0,25	0,01	1,11

Analytica	ai uata										
Horizon	Depth, cm	рН H2O	pH KCl	EC, dS/m	C wetcomb., %	C drycomb., %	Loss on ignition, %	Fe <sub>2</sub> O <sub>3</sub> d (Mehra- Jackson)	Fe <sub>2</sub> O <sub>3</sub> o (Tamm)	Fe <sub>2</sub> O <sub>3</sub> total	Al <sub>2</sub> O <sub>3</sub> d (Mehra- Jackson)
0	1-0	5,55	4,50	-	-	-	81,53	-	-	-	-
А	0-4	6,25	5,45	0,03	3,72	4,62	15,93	0,53	0,23	1,32	0,14
Bh	4-9	6,85	5,55	0,02	1,24	1,45	4,97	0,29	0,29	1,36	0,39
Bg@	9-30	6,95	5,15	0,03	0,12	0,17	-	0,41	0,14	0,78	0,13
BCg	30-80	6,75	4,70	0,03	0,11	0,22	-	0,21	0,05	1,21	0.09
Cg	80-120	6,85	4,70	0,03	0,07	0,19	-	0,14	0,01	1,11	0,07



#### Cation exchange capacity and exchangeable bases

			NH40AC								
			Base	s, cmol	/kg		CEC				
Hori- zon	Depth, cm	Ca <sup>2+</sup>	Mg <sup>2+</sup>	K+	Na+	Sum	CEC cmol/ kg				
А	0 - 4	15,01	0,87	0,29	0,01	16,18	17,74				
Bh	4 - 9	6,26	0,38	0,04	0,02	6,71	8,49				
Bg@	9 - 30	1,23	0,17	0,02	0,01	1,44	1,43				
BCg	30 - 80	2,08	0,51	0,02	0,01	2,62	2,70				
Cg	80 - 120	1,34	0,41	0,05	0,01	1,80	0,94				

#### **Pedogenesis and Soil Classification**

The environment of this soil makes a feeling that one should see a soil like Podzol or Spodosol. However it is possible to see only weak features of Al-Fe-humus eluviation and illuviation in this profile. Neither color nor chemical criteria fit podzol-spodosol units of WRB and Soil Taxonomy systems. The most manifested features of this profile is redoximorphism in spite of the generally good drainage and (cryo?)turbations. The question mark is because of very similar features of uprooting turbations in sandy soils of permafrost-free areas. The stagnic features are because of seasonal freezing and temporary impermeable horizon occurring during spring time. The another ultracontinental characteristic is high base saturation in this soil in spite of sandy material and acid litter of pine forest.

The WRB correlation is good reflections of main features except the absence of Turbic qualifier for Stagnosols, that should be the prefix one. Soil Taxonomy is not yet good elaborated for Entisols with gelic temperature regime. According to the basic logic of the system this soil should be Aquic Gelipsamment but there is no such a group in Soil Taxonomy now. So, it can be correlated now as Aquic Haplogelept or Typic Gelaquent. In both cases sandy material and turbations are not reflected in the soil name.

It is also not clear position of this soil in Russian classification as there are no "Stagnozems" in it.

### **DAY 2.**

### Abalakh alas vicinities. Haplic Cryosol Albic Luvic Sodic. Profile 14.

This soil represents the most widespread kind of soil in Central Sakha (Yakutia) under larch forests. **Site 14** N61<sup>0</sup>40'52,5" E130<sup>o</sup>53'54,8"

Vicinities of Tabaga settlement (right bank of the Lena river), road from Maya village to Abalakh lake. A typical taiga of Central Yakutia. Larch forest with cowberry (red bilberry), old fire site, burnt stumps of old (100-150 years) trees, young larch trees of 40-50 years old, undergrowth – larch, cowberries, green mosses.

,	Í		les, green mosses.	1					
0	0	+10-0	10YR 3/3 dark brown; almost black in the	WRB					
			lower part; moist; soft consistence; organic	Haplic					
			residues of moderate to strong (lower horizon	Cryosol					
			part) degree of decomposition; many grasses;	(Calcaric,					
			shrubs; trees roots; many small tree charcoals at	Siltic, <u>Albic,</u>					
			the lower boundary; boundary – abrupt	<u>Luvic,</u>					
			distinctness, smooth topography	Sodic)					
E	EL	0-5(12)	10YR 6/2 grayish yellow brown; soft						
	(BPLe)	)	consistence; moist; silt; platy - fine subangular	Soil					
			blocky structure; porous; lower part of the	Taxonomy					
			plates is more dark than the upper one; few	Natric					
			charcoal residues; many roots; fine iron	Argiorthel					
			mottles; boundary – abrupt distinctness, wavy						
			topography	Russian					
Bt	BPLt	5(12)-	10YR 4/3 dull yellowish brown; moist; silt	Палевые					
		14(20)	clay loam; weak angular blocky-platy structure;	осолоделые					
			few clay cutans on peds surfaces; boundary –	Pale solodic					
			clear distinctness, wavy topography 2.5Y 4/4 olive brown; slightly hard; silt loam;						
Bwk	BPLca	14(20)-45							
			effervescence when reacted with HCL;						
			boundary – gradual distinctness, smooth						
			topography						
BCkf	⊥BCca	45-80	2.5Y 4/3 olive brown; silt loam; less structured						
			and less roots than in the upper horizon.						
			Permafrost at 80 cm depth.						
		rofile at site 14		Γ					
Depth,		t <sup>0</sup> C							
+8 (un	der	4,6							
moss)									
9		4,2							
20		3,7							
30		3,2							
40		2,7							
50		2,2							
60		1,6							
70		1,1							
80		0,5							
90		-0,1 (not							
		frozen)							
100		-0,3 (frozen)							

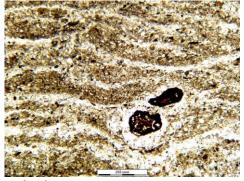
#### Micromorphology

 $\mathbf{E} - \mathbf{0}$ -12 cm. Light gray material with fine lenticular microstructure. Within the lenticular aggregates the differentiation of the particles is clearly visible: the silty micro-zones are characteristic for the upper part of peds and clayey one - for the lower part (Fig. 2a, b). Large number of carboniferous and ferruginous root residues are characteristic. Many of plant residues are fragmented, some of them are surrounded with ferruginous fine material due to their decomposition(Fig. 2c). Micromass is humus-clay, isotropic (undifferentiated b-fabric). There are fungi sclerotia. Quartz, feldspar, mica and amphiboles perdominate in coarse material. Phytoliths are also found. Mineral grains are angular.


**Bt** – **12-20 cm.** The material is patchy coloured and different in structure in two thin sections from this horizon. In one of thin sections the material is a reddish-brown, having complex granular-lenticular microstructure (Fig. 2d) with somegranular aggregates forming microzones of concentric striated ("ooid") b-fabric. For this thin section loose silty infillings including excrements of soil microfaunaare markedin the interped pores. Plant residues in the form of ferruginous cross-sections of roots dominate. In another thin section clay material is darker because of microzonal high humus content, it has fine prismatic (blocky) structure (Fig. 2e) and high optical orientation of clay forming striated, and particularly granostriated b-fabrics. At higher magnifications thin clay coatings can be seen in interpedal and fine intrapedal pores (Fig. 2f). There are also isolated dendritic iron-manganese growths.

**Bwk** – **30-40 cm** Light brownish material with an abundance of roots slices of different sizes and with traces of biogenic destruction (Fig. 2g). Structure is complex lenticular granular. Color of plant remains is less black than the overlying horizon. Micromass is humus-clay-carbonate with crystallitic b-fabric. In some microzones trending formation of carbonate nodules and cutanstake place at the background of iron-humus clots and ferruginous excrements (Fig. 2h). Calcite appeared as a part of minerals in a coarse silt size fraction. Also, there are coarse-silt infillings, which include those other than silicate minerals are coarse-silt grains of calcite.

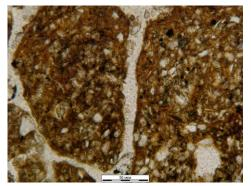
**Conclusion.** In In the wholeprofile complex granular-lenticular structure is characteristic, it tends to form porostriated b-fabric (around channels and root)(Fig. 2d, g). Features of high biogenic activityare marked in all horizons. Cryoturbation contribute to the formation of high heterogeneity in the microstructure in all horizons, including in the horizon with signs of textural differentiation. For the last onefine subangular prismatic structure and the formation of thin clay coatings and hypocoatingswere observed (Fig. 2e, f). The formation of dense matrix micriticpedofeatures the background of local ferruginization and humus impregnation of the fine materialis characteristic for the carbonate horizon (Fig. 2h).



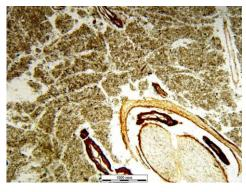
a) 0-12 cm




c) 0-12 cm



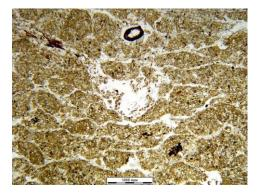
e) 12-20 cm




g) 30-40 cm




b) 0-12 cm



d) 12-20 cm



f) 12-20 cm



h) 30-40 cm

Fig.2. (prof. 14): a) Lenticular structure with the differentiation of the particles inside peds: dusty microzones in the upper faces and clayey ones in the bottom; carbonized remains of roots (PPL); b) the same, the isotropic clay-humus micromass (XPL); c) fissured ferruginized plant residue with a zone ferruginized groundmass around it (PPL); d) (PPL); d) a material with lenticular-crumb structure with excrements of soil microfauna along the slightly decomposed roots (PPL); e) clay-humus plasma in small prismatic aggregates (PPL); f) The same field - thin clay coatings and hypocoatings in interpedal and fine intrapedal pores (XPL); g) crumb-lenticular structure around the big crossections of the roots (PPL); h) zone with humus-clay-carbonate micromass and carbonate matrix pedofeatures, ferruginized excrement of soil microfauna (XPL)



#### Pedogenesis and Soil classification

This is texture-differentiated alkaline soil with shallow permafrost but without cryoturbations in standard profile (can be seen in larger one). The genesis of texture differentiation is likely related to sodium and magnesium in exchangeable bases but it is in contradiction with clay mineral distribution as smectite is relatively stable in alkaline conditions. Another explanation is that the differentiation was of acid origin, but the reaction is masked by periodical upward migration of the bases to the front of freezing. Anyway, the processes result in the strong clay translocation and the formation of E and Bt horizons. However, the cutans are not well-pronounced as cryogenic redistribution destroy them and involve the translocated clay into the matrix. This unusual combination of environment and soil properties

(alkaline soil under acid litter and typical taiga vegetation) can add to WRB subunits. Now we classify the soil as Haplic Cryosol (Calcaric, Siltic, <u>Albic, Luvic, Sodic</u>), and last three qualifiers are suffix ones because they are not anticipated and Albic and Luvic ones are not in the list of Cryosol prefix qualifiers. They should be added. Soil Taxonomy is better in this case as it has the subgroup of Natric Argiorthels. This name fully reflects the properties and genesis of this soil. The correlation in Russian system is problematic as the texture differentiation is too strong for a Pale soil and neither eluvial nor illuvial horizon fit criteria of that of Podzolic soils or Solonetzes because of reaction, thin cutans and structure.

### Particle-size distribution

Horizon	Depth, cm	Bulk density	Sand >0,063	Silt 0,063-0,002	Clay <0,002
Ο	10-0	-	-	-	-
Е	0-5(12)	1,41	4,22	88,60	7,18
Bt	5(12)-14(20)	1,30	3,88	60,06	36,06
Bwk	14(20)-45	1,37	3,38	79,54	17,08
BCkf	45-80	1,39	3,85	80,63	15,52
BCkffrozen	80-90	-	4,44	82,6	12,96

# Analytical data

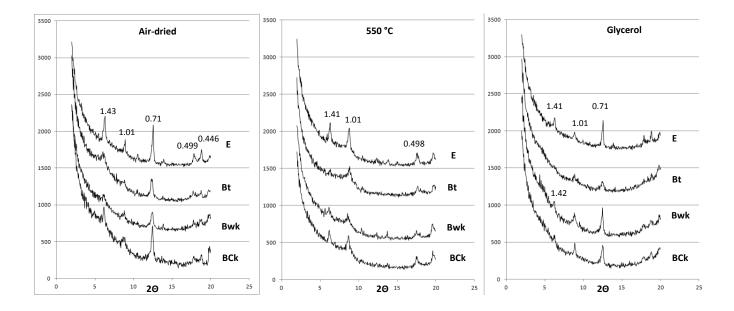
Horizon	Depth, cm	pH H2O	pH KCl	EC, dS/m	C wetcomb., %	C drycomb., %	Loss on ignition, %	Fe <sub>2</sub> O <sub>3</sub> d (Mehra- Jackson)	Fe <sub>2</sub> O <sub>3</sub> 0 (Tamm)	Fe <sub>2</sub> O <sub>3</sub> total	Al <sub>2</sub> O <sub>3</sub> d (Mehra- Jackson)
0	10-0	6,40	5,20	-	-	-	77,39	-	-	-	-
E	0-5(12)	8,15	6,65	0,07	1,65	1,92	-	0,94	0,30	3,60	0,07
Bt	5(12)- 14(20)	7,65	6,35	0,06	0,74	1,23	-	1,74	0,42	6,45	0,36
Bwk	14(20)-45	9,05	7,90	0,12	0,64	2,50	-	0,87	0,20	4,55	0,19
BCkf	45-80	9,30	7,90	0,11	0,48	0,94	-	0,97	0,20	5,07	0,16
BCkf frozen	80-90	9,35	7,95	0,14	0,33	0,97	-	1,02	0,20	4,69	0,14

# Cation exchange capacity and exchangeable bases

		NH4OAC						AgTU					BaCl2		
			Base	es, cmo	ol/kg		CEC	Bases, cmol/kg					ECEC	GEG	
Hori- zon	Depth, cm	Ca <sup>2+</sup>	Mg <sup>2+</sup>	K+	Na+	Sum	CEC cmol/ kg	Ca <sup>2+</sup>	Mg <sup>2+</sup>	K+	Na+	Sum	ECEC, cmol/ kg	CEC cmol/ kg	CaCO <sub>3</sub>
Е	0-5(12)	4,02	3,81	0,00	1,05	8,88	6,24	4,11	2,88	0,00	0,99	7,99	5,39	8,33	
Bt	5(12)- 14(20)	15,53	14,87	0,42	0,89	31,71	22,54	13,79	14,39	0,24	0,93	29,35	25,77	24,17	
Bwk	14(20)-45	21,23	10,86	0,21	0,60	32,90	8,15	21,86	10,75	0,04	0,52	33,17	26,46	16,67	9,37
BCkf	45-80	19,87	10,13	0,18	0,55	30,73	10,28	17,08	10,23	0,13	0,56	28,00	23,18	16,67	4,05
BCkf frozen	80-90	15,31	9,66	0,25	0,64	25,86	7,35	18,67	9,85	0,23	0,96	29,71	22,98	16,67	4,05

### Bulk chemical composition, %

Horizon	Depth, cm	Na <sub>2</sub> O	MgO	Al <sub>2</sub> O <sub>3</sub>	SiO <sub>2</sub>	P <sub>2</sub> O <sub>5</sub>	SO <sub>3</sub>	Cl	K <sub>2</sub> O	CaO	TiO <sub>2</sub>	MnO	Fe <sub>2</sub> O <sub>3</sub>
E	0-5(12)	2,87	1,54	14,09	68,32	0,08	0,18	0,02	2,64	1,64	0,66	0,04	3,60
Bt	5(12)- 14(20)	1,49	2,71	17,35	57,66	0,12	0,12	0,02	2,61	1,64	0,76	0,06	6,45
Bwk	14(20)- 45	1,46	3,14	13,61	56,08	0,12	0,16	0,03	2,51	5,89	0,61	0,06	4,55
BCkf	45-80	1,92	3,08	15,78	61,81	0,12	0,14	0,03	2,66	3,20	0,78	0,07	5,07
BCkf frozen	80-90	1,74	2,45	14,54	59,27	0,14	0,14	0,02	2,46	2,78	0,70	0,07	4,69



The E horizon of this profile contain mainly well-crystallized minerals: chlorite, illite, and kaolinite. Other horizons, namely Bt, Bwk and BCk, in contrast, have mainly illite-vermiculite, chlorite-vermiculite and kaolinite with minor presence of illite, chlorite (only in the Bwk and BCk horizons), and only traces of swelling components in the Bwk horizon. Taking into account common composition of the parent materials in the region (illite + smectite + kaolinite with some chlorite), we can hypothesize that pedogenetic processes resulted in the destruction of smectite and gradual transformation of illite and chlorite to mixed-layered minerals with vermiculite layers. In the upper horizon these metastable components seem to dissolve, leaving only resistant "pure" minerals.

### Abalakh alas. Salic Fluvisol. Profile 13-1.

This is very specific soils with sodium-carbonate-chloride salinization and deep talik under mass of water of Abalakh lake.

Sites 13-	-1, 13-2 N61 <sup>0</sup>	241'04,4" E131 <sup>0</sup>	<sup>0</sup> 09'40,05" H~157 m	
	,	files are on the te		
			ay from the water boundary, flat ground surfa	ce. Projective
			me spots of Salicornia. The pit was established	l on vegetation
pattern, t	the surface has	greenish algal fi	lms, no salt crust.	
Ak	Wca	0-2	2.5Y 4/1 yellowish gray; moist; soft	Gleyic
			consistence; silt loam; platy-subangular	Episalic
			blocky structure; many roots	Fluvisol
Ck	Cca	0-10	2.5Y 5/2 dark grayish yellow; silt - fine	(Sodic Siltic
			layered material: alteration of gray and	<u>Alcalic</u>
			dark gray layers with higher content of	Carbonatic)
			clay and silt; layers thickness – first mm;	
			slightly hard lacustrine sediments;	Soil
			boundary - abrupt distinctness, smooth	Taxonomy
			topography.	Typic
2Ckzr	DG1ca s	10-40	10Y 5/1 gray, slightly hard; silt; alteration	Gelaquent
			of layers with silty and sandy material;	
			layers thickness – first mm to first cm; few	Russian
			vertically oriented intrusions of the upper	Солончак
			horizon 1-2 cm wide and 12 cm long; platy	глеевый
			structure; few roots; boundary - clear	содовый
			distinctness, smooth topography.	Solonchak
3Ckz	D2ca	40-60	2.5Y 4/2 dark grayish yellow; silt; weakly	gleyic
			layered material; few roots; boundary -	sodium
			clear distinctness, smooth topography.	carbonate
4Ckr	D3ca	60-90(105)	5Y 4/1 gray; more dark than the upper	
			material	
5Ckhr	D4hca	90(105)-120	5Y 2.5/2 olive black; slightly hard; moist;	Borehole to
			silt loam; matrix of lacustrine genesis with	250 cm
			many inclusions of woody and grassy	depth,
			remnants some of which are coalified; fine	$t=+4^{\circ}C$ , no
			orange mottles; boundary - abrupt	permafrost
			distinctness, irregular (wedge-shaped)	observed,
			topography.	probably due
6Ckr	D5g	120-170	Patchy – on olive-gray (5GY 5/1) matrix	to the deep
			there are 7.5YR 4/4 brown mottles; silt	talik
			loam; boundary - abrupt distinctness,	
			smooth topography.	
7Ckr	D6G	170-250	Borehole sample. 5 GY 5/1 olive-gray,	
			slightly hard; wet; silt loam; plastic.	




Fig. 3 . Microfeatures (prof. 13.1) a) sedimentogene bended distribution of fine and coarse particles (PPL); b) the same field, the sub-horizontal distribution of mica plates of (XPL); c) ferruginous coatings on minerals and small ferruginous nodules (XPL); d) the same, angular coarse grains and plates of mica (XPL) e) single thin carbonate coatings (XPL); f) fine carbonate micronodules, slightly crystallitic b-fabric (XPL).

#### Micromorphology

**A** - **0-10 cm.** The material is heterogeneous by color (pale light yellow and brownish-reddish layers) within the platy units. This heterogenity is due to banded distribution pattern of silty and clayey-silty materials (Fig. 3a). The content of the fine material is particularly low in layers with a predominance of coarse silt size grains (undifferentiated b-fabric; c /f related distribution - coarse monic), in the layers with highest content of claythefine material is carbonate-clay-humus(b-fabric is crystallitic), groundmass is dense silty clay (c / f related distribution is close porphiric). Subhotizontal distribution and orientation of the mica plates (biotite-phlogopite ones and light mica - muscovite) and thin fragments of carbonized plant tissues suggests that the deposition of the material took place in stagnant water (Fig. 3b). There is finely dispersed organic matter and fine charcoal particles in composition of the micromass. The live roots are large and they dissect platy aggregates. Mineral composition of the coarse fractions isvarious and includingquartz, feldspar, different micas, amphibole, epidote, calcite and aragonite. The grains of minerals are ocovered with Fe-coatings (Fig. 3c, d). The very small micritic coatings and carbonate nodules are met rarely (Fig. 3e, f).

**Conclusion.** The soil is formed on the lacustine sediments, which are characterized by alternating of fine silt, coarse silt and clayey silt layers. Subhorizontal distribution of mica platelets suggests periodically slow sedimentation of silt particles in the stagnant water. Microfeatures of soil formation are weakly manifested. You can note the weak migration of carbonates to form rare coatings and very small nodules (segregation embryos). Fresh roots dissect sedimentogenic platy aggregates and layers. Active biogenic processing is not identified. Fe-coatings on mineral grains are most likely inherited from the soil-forming material.

Horizon	Depth, cm	Bulk density	Sand >0,063	Silt 0,063-0,002	Clay <0,002
Ak	0-2	1,30	5,66	79,68	14,66
Ck	0-10	1,41	6,44	84,18	9,38
2Ckzr	10-40	1,51	2,85	93,13	4,02
3Ckz	40-60	1,34	6,70	88,24	5,06
4Ckr	60-90(105)	1,59	5,10	90,92	3,98
5Ckhr	90(105)-120	1,49	3,12	80,30	16,58
6Ckr	120-170	-	4,57	76,71	18,72
7Ckr	170-250	-	3,64	76,90	19,46

#### Particle-size distribution

#### Bulk chemical composition, %

Horizon	Depth, cm	Na <sub>2</sub> O	MgO	Al <sub>2</sub> O <sub>3</sub>	SiO <sub>2</sub>	<b>P</b> <sub>2</sub> <b>O</b> <sub>5</sub>	SO <sub>3</sub>	Cl	K <sub>2</sub> O	CaO	TiO <sub>2</sub>	MnO	Fe <sub>2</sub> O <sub>3</sub>
Ak	0-2	2,45	4,52	14,44	64,08	0,18	0,13	0,06	2,85	4,17	0,72	0,07	3,74
Ck	0-10	3,07	3,87	13,66	63,82	0,15	0,15	0,18	2,75	3,81	0,62	0,06	3,51
2Ckzr	1040	2,62	6,13	13,93	59,66	0,13	0,17	0,31	2,78	3,96	0,74	0,08	4,70
3Ckz	40-60	2,93	3,20	13,25	60,17	0,14	0,12	0,09	2,54	3,70	0,63	0,06	4,05
4Ckr	60- 90(105)	2,25	2,55	14,75	62,47	0,15	0,17	0,03	2,69	3,41	0,69	0,06	4,31

Horizon	Depth, cm	pH H2O	pH KCl	EC, dS/m	C wetcomb., %	C drycomb., %	Loss on ignition, %
Ak	0-2	10,15	8,40	0,82	1,11	2,05	-
Ck	0-10	10,25	9,00	0,67	0,37	1,32	-
2Ckzr	10-40	10,15	9,00	1,18	0,54	2,01	-
3Ckz	40-60	10,30	8,80	0,52	0,27	1,11	-
4Ckr	60-90(105)	10,05	8,20	0,42	0,43	1,11	-
5Ckhr	90(105)-120	9,80	7,80	0,17	1,31	1,59	7,08
6Ckr	120-170	9,75	8,10	0,24	0,40	1,83	-
7Ckr	170-250	9,55	8,05	0,23	0,51	1,23	-

#### Cation exchange capacity and exchangeable bases

r				NH4	OAC			AgTU						BaCl2	
		Bases, cmol/kg					ana	Bases, cmol/kg					FOFO		~
Hori- Depth, zon cm	Ca <sup>2+</sup>	Mg <sup>2+</sup>	K+	Na+	Sum	CEC cmol/ kg	Ca <sup>2+</sup>	Mg <sup>2+</sup>	K+	Na+	Sum	ECEC, cmol/ kg	CEC cmol/ kg	CaCO <sub>3</sub>	
Ak	0-2	10,83	7,95	0,51	0,92	20,21	8,38	12,62	8,92	0,35	10,52	32,40	20,46	14,17	6,25
Ck	0-10	9,61	6,70	0,33	10,80	27,44	7,25	13,27	9,31	0,22	15,92	38,72	23,02	11,67	6,12
2Ckzr	10-40	9,39	10,91	0,55	16,64	37,49	11,50	9,23	12,71	0,29	24,64	46,86	31,12	16,67	9,05
3Ckz	40-60	11,61	7,84	0,32	9,38	29,15	7,10	13,42	11,91	0,17	12,53	38,02	27,60	10,83	5,59
4Ckr	60-90(105)	14,06	5,17	0,33	6,67	26,24	9,69	15,85	6,46	0,26	8,24	30,80	25,02	15,00	4,91
5Ckhr	90(105)- 120	12,15	8,87	0,47	7,39	28,88	16,31	9,25	6,88	0,42	7,26	23,81	21,38	20,00	0,45
6Ckr	120-170	15,77	11,67	0,28	5,15	32,87	11,85	13,38	11,01	0,17	4,64	29,20	22,43	15,00	10,35
7Ckr	170-250	25,93	9,59	0,32	3,91	39,74	11,33	19,74	8,22	0,27	4,44	32,67	23,84	13,33	7,71

#### Pedogenesis and Soil classification

This soil is very unusual in cold conditions of the Northern hemisphere but more similar to those of arid areas of Antarctic. The soil is very primitive because of both the juvenility and the excess of toxic salts – see the table in the subchapter "General characteristics of investigated soils" at the end of "Day 4". These salts are mostly sodium carbonates and chlorides. The quantity of these salts are enough for the WRB criteria, but not fit criteria of salic horizon in Soil Taxonomy (electro conductivity >30 dS/m in saturated extract). The parent material is lacustrine sediment with well pronounced layers and lamellae differed in texture, carbon and other elements content. Reductic features are also pronounced in subsurface horizons. So, the classification of this soil is different in the systems we work with.

In the WRB system it is Gleyic Episalic Fluvisol (Sodic Siltic <u>Alcalic Carbonatic</u>), as Fluvisols are in front of Solonchaks in the key. Alcalic and Carbonatic are the new suffix qualifiers for Fluvisols. In Soil Taxonomy neither salic nor fluvic features are reflected in the name of the nearest subgroup - Typic Gelaquent. And in Russian system this soil is Solonchak gleyic sodium carbonate.

#### Abalakh alas. Stagnic Solonetz Turbic. Profile 13-2.

Site 13-2 15 m from site 13.1 and 85 m away from the lake water boundary. Halophytic meadow.										
100% pro	ojective cover	of grasses, dande	elions, Salicornia.							
Agk	AUgca	0-10	10YR 4/1 brownish gray; moist; slightly	WRB						
			hard; silt; platy - fine crumbly; many roots;	Mollic(?)						
			boundary - abrupt distinctness, wavy	Hyposalic						
			topography.	Stagnic						
Btn@	ASNg@ca	10-20	2.5Y 2.5/1 black (similar colour on the	Solonetz						
			intrapedal mass and on the ped surface but	(Magnesic,						
			more dark on the last one presumably due	Siltic, <u>Alcalic</u>						
			to thin coatings); slightly hard; moist; silt;	<u>Turbic,</u>						
	Molliglossic?)									
	blocky structure; cryoturbations; few fine									
			roots; boundary - abrupt distinctness, wavy	Soil						
			and irregular (tongue-shaped) topography,	Taxonomy						
			tongues (<5 cm wide) of this horizon	Mollic						
			penetrate to 70 cm depth .	Natraqualf						
2Bgk	2BMgca	20-55	5 YR4/2 grayish brown matrix with many							
			5YR 4/6 reddish brown mottles (3-4 mm	Russian						
			wide); slightly hard; moist; silt loam; platy	Солонец						
			to fine platy structure; boundary - gradual	темногуму-						
			distinctness, smooth topography.	совый						
2BCgk	2BCgca	55-140	5Y 5/2 grayish olive; slightly hard; moist;	глееватый						
			silt loam; platy structure; redoximorphic	засоленный						
			patterns - few orange mottles and light	криотурби-						
			gray fine mottles; boundary - clear	рованный						
			distinctness, smooth topography.	Solonets						
3Cgk	Dgca	140-200	Layered material; altering of 2.5Y5/2 dark	dark-humus						
			grayish yellow and 7.5Y 5/6 dark gray	gleyish						
			olive materials; silty loam; platy; few Mn	salinized						
			induced mottles	cryoturbic						

This is more developed soil on the lacustrine deposits of lake Abalakh.

#### Micromorphology

A (0-10) Non-uniform in color: on light grayish-brownish background lots of small brownish-yellow spots (Fig. 4a). Angular-blocky agregates are divided into separate coarse platy units. Matrix is characterized by high inter-, intra- and transpedal porosity. Plasma is humus-carbonate-clay, weakly anisotropic (Fig. 4b), with cryptocrystalline calcite, which is visible only at very high magnification. In intrapedal mass the organic material is represented by numerous carboniferiustissue fragments of different sizes, and in the pores and cracks the fragments of the roots of various degrees of decomposition are common. Dispersed dark humus (organinc pigment)predominates amoung humus microforms, andmicro-globular humus (humus punctuations) occur in certain microzones. The mineral composition of the skeletal grains includes quartz, feldspar, amphibole, pyroxene, thin plates of muscovite, thin crescent fragments of aragonite. The groundmass is greenish-yellowish in the reflected light. That indicates the impregnation of fine material with bivalent forms of iron. Clay and humus-clay coatings are

characteristic. Many large pores and crackscontain silt infillings; clay coatings withlow birefringence of clay occur in smaller pores. The pedofeatures of different composition and probably agetake place. The groundmass is characterized by fine material which is relatively higher in content of carbonates and lower in contents of fine sand and silt, incorporating complex Fe-calcite nodules (Fig. 4c) and clayey interlayers. The dense clay infillings of small intrapedal pores include fine humus particles determining the small-spotted colourpattern of the material in thin sections.

**Btn – 10-20 cm.** Grayish-brown (darker than the upper A horizon, due to the lack of small brown spots of dense clay infillings), compacted and quite porous. The angular-blocky structure characteristic. Horizon has a thick, almost isotropic clay-humus silty coatings (Fig. 4d). The microlamellaewith dark humus punctuations and fine silt size grains inclusions are characteristiceven for thin coatings (Fig. 4e). For intrapedal mass a high amount of carboniferous tissues (the size of their fragments is smaller than in the A horizon) is characteristic. Coatings are fragmented, in the form of small fragments (papules), they are assimilated into the groundmass like in the A horizon. The micromass is weakly anisotropic humus-carbonate-clay, carbonates are in the micritic form are scattered in the soil mass. The mineralogical composition as a whole is similar to the overlying horizon, but differ by the occurrence of randomly distributed angular grains of sand and larger plates of muscovite.

**Bg- 20-55 cm**. Heterogeneously coloured and generally contains less humus than overlying horizon. At the light brownish background the micro-zones are marked with a gray colour, their distribution is the chaotic(Fig. 4f). The structure is complex platy,angular blocky. There are nearly isotropic silty-clay-humus thin coatings and rounded papules in the intrapedal material. The matrix calcitenodules are found(Fig. 4g), these are visible only at very high magnification. The micromassis carbonate-clay, weakly anisotropic. Humus relics are found (Fig. 4g). Discret small particles of carboniferous plant tissuesoccur in small quantities.

**Conclusion.** Micromorphological features confirm that this soil can be classified as Solonetz, which is characterized by complex coatings indicating the multiphase input of fine material of different composition –fine silt, dispersed humus and clay. The heterogeneity of genetic horizons is related to cryoturbation. There are the relict humus aggregates with sharp boundaries(Fig. 4g) or humus microzones (with thin charcoal particles and dark dispersedhumus) with gradual transitions to the enclosing groundmass within the whole studied depth.

Horizon	Depth, cm	Bulk density	Sand >0,063	Silt 0,063-0,002	Clay <0,002
Agk	0-10	1,33	3,03	89,53	7,44
Btn@	10-20	1,50	6,15	84,73	9,12
2Bgk	20-55	1,64	2,87	76,37	20,76
2BCgk	55-140	1,69	2,88	75,40	21,72
3Cgk	140-200	-	3,98	79,02	17,00

#### **Particle-size distribution**




Fig. 4. Prof. 13.2 a) micro patchy colour pattern related to high amounts of yellow-brown clay infillings, concentrations of charcoal particles and humus impregnated microzones (PPL); b) clayey-silty-humus isotropic micromass (XPL); c) The complex iron-carbonate pedofeature (XPL); d) complex laminated silty-clay-humus coating (PPL); e) microlaminated humusclay coating (PPL); f) crumb-platy structure of the inhomogeneous in composition groundmass (PPL); g) speckled-crystallitic b-fabric of the clay-carbonate-humus micromass (XPL); h) The humus relic pedofeature: ellipsoid with a sharp boundary (PPL)

Horizon	Depth, cm	pH H2O	pH KCl	EC, dS/m	C wetcomb., %	C drycomb., %	Loss on ignition, %
Agk	0-10	9,45	8,10	0,16	1,29	2,93	12,18
Btn@	10-25	9,95	8,35	0,30	1,10	2,30	9,55
2Bgk	20-55	9,70	8,30	0,52	0,31	1,39	-
2BCgk	55-140	9,50	8,10	0,33	0,24	1,03	-
3Cgk	140-200	9,05	7,90	0,28	0,46	0,93	-

#### Cation exchange capacity and exchangeable bases

	-			NH40	DAC			AgTU					-	BaCl2	
		Bases, cmol/kg					CEC		Base	es, cmo	l/kg		ECEC	CEC	3
Hori- zon	Depth, cm	Ca <sup>2+</sup>	Mg <sup>2+</sup>	K+	Na+	Sum	n Kg C	Ca <sup>2+</sup>	Mg <sup>2+</sup>	K+	Na+	Sum	ECEC, cmol/ kg	CEC cmol/ kg	CaCO <sub>3</sub>
Agk	0-10	39,25	27,89	0,96	2,48	70,58	18,79	15,69	15,83	0,10	2,98	34,60	28,26	27,50	9,85
Btn@	10-25	28,97	36,97	0,37	8,46	74,78	17,66	10,69	22,89	0,23	7,73	41,53	29,59	21,67	8,91
2Bgk	20-55	14,90	14,79	0,19	7,02	36,89	9,26	13,93	17,75	0,16	9,25	41,09	28,43	17,50	8,73
2BCgk	55-140	17,34	12,47	0,20	4,52	34,53	11,54	17,91	12,01	0,21	4,97	35,11	26,55	13,33	7,28
3Cgk	140-200	21,99	8,75	0,35	2,40	33,50	12,68	19,71	7,71	0,25	2,88	30,54	24,13	13,33	4,14



#### Pedogenesis and soil classification

This soil is developed also on lacustrine sediments but not so layered than 13-1 profile because of more stable position. Solonetz with well manifested stagnic features is developed here. In WRB we classify this soil as Mollic(?) Hyposalic Stagnic Solonetz (Magnesic, Siltic, <u>Alcalic Turbic, Molliglossic?</u>). Last three qualifiers are not in the list of WRB 2006 edition for Solonetz. The question mark was put for Mollic because the horizon itself has 10 cm and while mixing with underlay it is not clear whether the structure fit Mollic criteria. Also not sure about if it is enough Molliglosic feature to name the soil. The correlation in the Soil Taxonomy is Mollic Natraqualf as there is no Gelaqualfs in this system. The properties fit Mollic subgroup criteria. In Russian system this soil is Solonets dark-humus gleyish salinized cryoturbic.

## **DAY 3.**

# Desyatkin Alas. Cryic Limnic Histosol. Profile 9-1.

Sites 0	<b>-1, 9-2, 9-3</b> 62 <sup>0</sup>	00'28 0" 12	$20^{0}25^{2}247^{2}$	
	-1, 9-2, 9-3 62 ies of Tyungyu		· · · · · · · · · · · · · · · · · · ·	
			dias dge. 100% projective cover of grasses, beadruby, knotg	
	s, sedges, reed a			grass, rare
L1	LDv	0-3	10 YR 3/2 brownish black; moist; soft consistence; many grass roots; boundary – clear distinctness,	WRB – Cryic
L2	LD1	3-50	<ul> <li>wavy topography.</li> <li>10 YR 3/2 brownish black; lacustrine peat with strong degree of decomposition; moist; large number of lake shells of 0.5 mm in diameter; effervescence when shells react with HCI; no effervescence of the general matrix; many roots in the upper part and few roots in the lower part; boundary - abrupt distinctness, smooth topography.</li> </ul>	Sapric Limnic Histosol (Sodic, Alcalic, <u>Magnesic)</u> Soil
Lf	⊥LD2	50-80	10YR 3/1 brownish black; moist; becomes wet at the depth of 70 cm; sapropel – mixture of strongly decomposed organic matter and fine sand/aleurite fractions; in some places – plants residues with low degree of decomposition – stems and leaves of hydrophytes, fish bones; many lake shells but less number than in the upper horizon; slight effervescence of the matrix when reacted with HCL	JohnTaxonomyTypicSapristelRussianТорфянаяэутрофнаямерзлотнаяPeatyeutrophicpermafrost
Tempe	rature profile at	t site9-1		<u>p • 1 1 1 0 0 0 0 0 0 0 0 0 0 0 0 0 0 0 0</u>
	Depth,	t <sup>0</sup> C		
	0	10,7		
	10	6,6		
	20	6,6		
	30	5,7		
	40	4,2		
	50	2,9		
	60	1,5		
	70	0,6		
	80-85	-0,3		

### Particle-size distribution

Horizon	Depth, cm	Bulk density	Sand >0,063	Silt 0,063-0,002	Clay <0,002
L1	0-3	-	-	-	-
L2	3-50	0,31	-	-	-
Lf	50-80	0,36	-	-	-

Horizon	Depth, cm	pH H2O	pH KCl	EC, dS/m	C wetcomb., %	C drycomb., %	Loss on ignition, %
L1	0-3	-	-	-	66,36*	35,69	-
L2	3-50	8,85	7,55	0,12	84,90*	68,26	86,17
Lf	50-80	9,35	8,05	0,13	61,03*	41,63	64,20

Cation exchange capacity and exchangeable bases

			NH4OAC						AgTU					BaCl2	
		Bases, cmol/kg					ana		Bases, cmol/kg				EGEG	<b>GEO</b>	
Hori- zon	Depth, cm	Ca <sup>2+</sup>	Mg <sup>2+</sup>	K+	Na+	Sum	CEC cmol/ kg	Ca <sup>2+</sup>	Mg <sup>2+</sup>	K+	Na+	Sum	ECEC, cmol/ kg	CEC cmol/ kg	CaCO <sub>3</sub>
L2	3-50	48,19	86,42	0,07	2,19	136,87	85,76	8,47	34,93	0,04	2,36	45,80	37,80	127,08	4,93
Lf	50-80	37,80	60,78	0,17	4,50	103,25	42,97	8,14	34,96	0,07	4,63	47,80	36,56	71,67	-



### **Pedogenesis and Soil Classification**

This soil originates from lacustrine peat now exposed on the soil surface. The diagnostic feature of former formation in lake is a lot of shells in the peat horizon. The classification is both easy and difficult as Limnic features undoubtedly we have in this profiles are not anticipated for such cold soils. In WRB system this soil is Cryic Sapric Limnic Histosol (Sodic, Alcalic, Magnesic) the last one is not on the list. In Soil Taxonomy it is correlated with Typic Sapristel, as there are no Limnic units in Histels. In Russian System it is Peaty eutrophic Peaty eutrophic permafrost soil because Limnic is absent in the system. Permafrost subtype for peaty soils is also forgotten in this system.

# Desyatkin Alas. Thapto-Histic Limnic Fluvisol. Profile 9-2.

Site O	-2. 35 m from 19	ke water b	oundary, Dyodya stage100% projective covera	ne less sedres
haylar		ike water u	oundary, Dyodya stage 100% projective covera	ge, iess seuges,
AH	AUca	0-10	10 YR 2/1 black; slightly hard; moist; mixture of mineral material and lacustrine organogenous sediments; granular-crumbly structure; sandy (clay) loam; carbonates and readily soluble salts in the lower part of horizon; many roots; especially in the upper 1-2 cm; effervescence when reacted with HCL; boundary - clear distinctness, smooth topography.	WRB Gleyic Thapto-Histic Limnic Fluvisol (Calcaric, Sodic, <u>Alcalic, Magnesic,</u> <u>Turbic</u> ) Soil Taxonomy
L	LD1ca	10- 20(35)	10 YR 2/2 brownish black; moist; soft consistence; strongly decomposed lacustrine peat; few lacustrine shells; common roots; root channels with reddish yellow tubules; boundary - clear distinctness, wavy topography.	Thapto-Histic Endoaquoll (no Gelaquolls in ST) Russian
Lk@	LD1gcamr@	20(35)- 50(52)	10 YR 3/1 brownish black; moist; soft consistence; lacustrine layer (sapropel?) significantly enriched with fine sand and silty material; numerous lacustrine shells; few roots; reddish yellow tubules along root channels; boundary - abrupt distinctness, smooth topography.	Иловато-Торфяная эутрофная криотурбированная Clayey-Peaty eutrophic cryoturbic
Lk	LD2camr	50(52)- 62	2.5Y 2.5/1 black; lacustrine sapropel (?) layer; numerous lacustrine shells; few roots; boundary – abrupt distinctness, smooth	
Cr	G1ca	62-90	5GY 4/1; dark olive gray; organic layer (1cm) in the upper part; moist; slightly hard; silt loam; fine platy structure	
Crh	G2hca	90-120	5GY 2/1 differs from the upper horizon by more dark – olive black colour	
Crf	Gca	120- 250	5GY 4/1 similar to G1ca horizon; but differs in higher hydrophytes and woody remnants content. Permafrost - 250 cm	

### Particle-size distribution

Horizon	Depth, cm	Bulk density	Sand >0,063	Silt 0,063-0,002	Clay <0,002
AH	0-10	0,81	43,5	47,84	8,66
L	10-20(35)	0,68	-	-	-
Lk@	20(35)-50(52)	1,04	-	-	-
Lk	50(52)-62	0,91	-	-	-
Cr	62-90	1,59	37,73	52,05	10,22
Crh	90-120	1,43	11,48	72,78	15,74
Crf	120-250	-	65,39	28,57	6,04

Horizon	Depth, cm	pH H2O	pH KCl	EC, dS/m	C wetcomb., %	C drycomb., %	Loss on ignition, %
AH	0-10	9,95	9,00	0,96	30,31*	14,24	28,40
L	10-20(35)	9,25	8,45	0,41	49,60*	39,64	37,26
Lk@	20(35)- 50(52)	9,15	8,00	0,20	8,02	9,73	13,86
Lk	50(52)-62	9,00	7,90	0,08	7,26	7,61	15,60
Cr	62-90	9,25	8,30	0,15	0,76	1,23	6,25
Crh	90-120	9,10	8,20	0,15	1,64	2,38	8,98
Crf	120-250	9,25	8,30	0,20	0,55	1,56	-

#### Cation exchange capacity and exchangeable bases

		NH4OAC							AgTU						
		Bases, cmol/kg				a <del>-</del> a		Bas	es, cmo	l/kg			<u> </u>		
Hori- zon	Depth, cm	Ca <sup>2+</sup>	Mg <sup>2+</sup>	K+	Na+	Sum	CEC cmol/ kg	Ca <sup>2+</sup>	Mg <sup>2+</sup>	K+	Na+	Sum	ECEC, cmol/ kg	CEC cmol/ kg	CaCO <sub>3</sub>
AH	0-10	13,10	77,38	0,17	9,92	100,58	31,31	0,54	39,02	0,02	11,03	50,61	37,06	49,17	6,53
L	10-20(35)	20,26	62,67	0,14	15,94	99,01	39,82	1,88	32,93	0,01	19,43	54,25	36,58	59,17	3,23
Lk@	20(35)- 50(52)	23,70	17,28	0,21	1,10	42,30	11,73	9,84	14,16	0,13	1,22	25,35	20,27	20,83	3,77
Lk	50(52)-62	26,22	21,07	0,24	1,19	48,72	16,14	11,35	17,47	0,13	1,36	30,30	24,47	25,00	2,66
Cr	62-90	14,33	11,07	0,71	0,71	26,82	7,41	13,88	11,74	0,29	0,88	26,80	21,45	14,17	4,87
Crh	90-120	15,97	14,55	0,86	0,94	32,33	10,36	13,73	14,97	0,45	0,95	30,11	24,55	16,67	5,50
Crf	120-250	7,02	6,07	0,56	0,51	14,17	3,90	9,31	5,87	0,22	0,75	16,16	13,67	8,33	1,27



#### **Pedogenesis and Soil Classification**

This soil also originates from lake sediments but being in subaerial conditions for many years and having got some mineral fine earth from the slopes has a organic mineral horizon fitting criterium of Mollic horizon by Corg. content (not by depth), organic horizon beneath and reduction conditions in layered mineral horizon. In WRB this soil is Gleyic Thapto-Histic Limnic Fluvisol (Calcaric, Sodic, <u>Alcalic, Magnesic, Turbic</u>). In Soil Taxonomy it is Thapto-Histic Endoaquoll - no Gelaquolls in ST but criteria for epipedon are not as strict as for the WRB. In Russian system it is Clayey-Peaty eutrophic cryoturbic soil that is not adequately reflect the lacustrine origin.

### Desyatkin Alas. Endogleyic Stagnosol Albic Arenic Turbic. Profile 9-3.

**Site 9-3** 20 m away from the site 9-2. Projective cover - 100%. Few mosses, flowering dandelions, less sedges. Three morphones in various parts of profile

sedges. T	Three morpho	ones in var	ious parts of profile	
А	AU-AJca	0-14	10 YR 4/1 brownish gray; slightly hard; sandy	WRB
			loam; weak fine subangular blocky structure;	Endogleyic
			many roots; slight effervescence when reacted	Stagnosol (Albic,
			with HCL; boundary – clear distinctness, wavy	Calcaric, Sodic,
			topography.	Alcalic, Arenic,
E@	EL1gca@	14-25	10 YR 6/2 grayish yellow brown main matrix	<u>Turbic</u> )
			with olive gray and dull yellow hue 7.5Y 5/8,	
			2.5Y 6/3; moist; slightly hard; sand; not	Soil Taxonomy
			structured; common roots; fine orange mottles;	Turbic Gelaquept or
			boundary – abrupt and clear distinctness, wavy	Turbic Haplogelept
			topography induced by cryoturbations.	
[A]@	[AU-	25-34	10YR 4/1 brownish gray; differs from surface	Russian
	AJca]@		analogue in the presence of orange-coloured	Элювозем
			mottles; boundary - abrupt distinctness, wavy	глееватый
			topography.	криотурбированный
E@	EL2gca@	32-36	2.5 Y4/3 olive, orange mottles, slightly hard;	Eluvozem gleyish
			moist; sandy loam; weak platy-subangular	cryoturbic
			blocky structure; few roots; boundary - abrupt	
			distinctness, smooth topography.	
Bwg@	BMgca@	14-32	10 YR 6/3, 5/3 dull yellow orange and dull	
			yellowish brown, matrix with orange mottles;	
			slightly hard; loamy sand; weak platy and weak	
			subangular blocky structure; common roots;	
			soil mesofauna channels; boundary - clear	
			distinctness, wavy topography.	
2BCg@	2BCg @	45-120	2.5Y 4/3 olive matrix with mottles of gray	
			(10Y 5/1) colour; slightly hard; silty loam;	
			platy/fine platy-crumbly structure; many orange	
			tubules along root channels; lower part of	
			horizon – orange grid on ped surfaces;	
			boundary - clear distinctness, smooth	
			topography.	
3Cg	3Dg@	120-	Silty loam layers of the same colour as the	
		160	previous horizon alternating with sandy	
			horizontal layers of orange-yellow colour and	
			1-4cm thickness; presumable permafrost level –	
			3m.	

#### **Particle-size distribution**

Horizon	Depth, cm	Bulk density	Sand >0,063	Silt 0,063-0,002	Clay <0,002
А	0-14	1,18	74,31	22,61	3,08
E@	14-25	1,55	89,86	7,8	2,34
[A]@	25-34	1,54	77,52	12,9	9,58
E@	32-36		63,46	29	7,54
Bwg@	14-32	1,55	86,7	10,04	3,26
2BCg@	45-120	-	34,2	51,8	14
3Cg	120-160	-	29,69	57,19	13,12

Horizon	Depth, cm	pH H2O	pH KCl	EC, dS/m	C wetcomb., %	C drycomb., %	Loss on ignition, %
А	0-14	8,45	8,00	0,12	1,12	2,19	9,15
E@	14-25	9,60	8,45	0,08	0,27	0,70	3,41
[A]@	25-34	9,85	8,65	0,13	0,41	1,39	5,02
E@	32-36	9,85	8,60	0,16	0,21	1,22	5,42
Bwg@	14-32	9,70	8,50	0,09	0,16	0,75	-
2BCg@	45-120	9,25	8,05	0,16	0,27	1,01	-
3Cg	120-160	8,55	7,00	0,18	0,26	1,06	-

#### Cation exchange capacity and exchangeable bases

	NH4OAC									Ag	gTU			BaCl2	
			Base	es, cmo	l/kg		~~~~~~~~~~~~~~~~~~~~~~~~~~~~~~~~~~~~~~~		Base	es, cmol	/kg			<u> </u>	-
Hori- zon	Depth, cm	Ca <sup>2+</sup>	Mg <sup>2+</sup>	K+	Na+	Sum	CEC cmol/ kg	Ca <sup>2+</sup>	Mg <sup>2+</sup>	K+	Na+	Sum	ECEC, cmol/ kg	CEC cmol/ kg	CaCO <sub>3</sub>
А	0-14	23,50	15,02	0,81	0,10	39,43	8,09	13,42	11,17	0,17	0,06	24,83	20,59	18,33	4,23
E@	14-25	6,56	11,66	0,22	0,19	18,63	2,37	9,07	15,14	0,04	0,21	24,47	18,57	7,50	3,55
[A]@	25-34	9,79	17,72	0,22	0,69	28,42	3,41	11,41	20,64	0,04	0,19	32,28	24,41	6,67	6,55
E@	32-36	10,02	13,97	0,24	0,89	25,12	2,51	14,42	18,05	0,06	0,92	33,44	25,95	8,33	6,84
Bwg@	14-32	9,50	12,67	0,15	0,26	22,58	1,40	11,17	14,87	0,04	0,28	26,36	21,51	5,83	5,71
2BCg@	45-120	15,31	7,36	0,38	0,80	23,84	6,52	17,72	6,92	0,26	0,75	25,66	23,02	12,50	5,18
3Cg	120-160	14,49	8,84	0,35	1,05	24,73	6,48	17,42	5,89	0,18	0,68	24,16	20,90	11,67	4,80



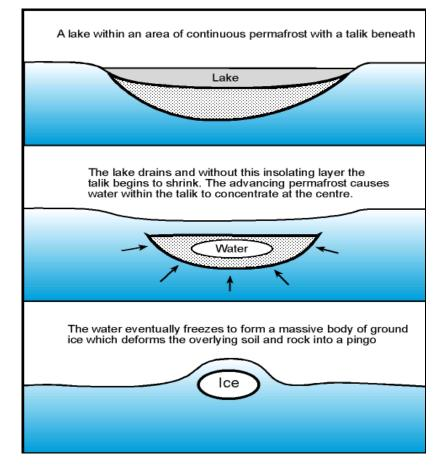
#### **Pedogenesis and Soil Classification**

The genesis of the soil is related to former lacustrine sediments, but of the other – coarser formation than previous one soil. The most mysterious element of this soil is eluvial horizon with pH value >9!! Exchangeable sodium percentage is low. Pronounced stagnic features and deep redoximorphic properties allow classifying this soil as Endogleyic Stagnosol (Albic, Calcaric, Sodic, Alcalic, Arenic, Turbic) in WRB.

Soil Taxonomy possible correlation is Turbic Gelaquept or Turbic Haplogelept as one can differently access if it is enough manifestation of redoximorphic features to insert "aqui" in the name. Russian classification has no relevant soil unit (Stagnozem) for this soil. Ignoring pH, we can name this soil as Eluvozem gleyish cryoturbic.

#### Observation point. Khonorosh alas. Bulgunyakh (pingo).





#### Description

This point illustrates the common phenomenon of continuous permafrost – bulgunyakh (in Sakha language) or pingo (in Inuvialuktun – western Innuit language). The formation of such phenomenon is shown on the scheme. The shells on the bulgunyakh surface prove the former lacustrine origin of the surface layers. The estimated 11,000 pingos exist on the Earth. The highest one is Kadleroshilik pingo in Alaska has 54 m of height.

### **DAY 4.**

### Tabaga post-agrogenic soil. Stagnic Cambisol Calcaric. Profile 2-1.

**Sites 2-1, 2-2, 2-3** trench established on the elements of cryogenic relief, "anthropogenic thermokarst". Abandoned arable land, close occurrence of polygonal ice wedges.

Site 2-1 N	V61 <sup>0</sup> 48'55,7"	E129 <sup>0</sup> 31'51,5"		
A	AUpa	0-12(15)	2.5Y 3/1 brownish black; moist; loose; silt loam; fine blocky subangular with weak granular structure; many roots, earthworm channels; intrusions of the lower horizon in a form of fine mottles; boundary - abrupt	WRB Stagnic Cambisol (Calcaric, Endosodic,
Bwk	BPLca	12(15)-35	distinctness, wavy topography. 2.5Y 6/4 dull yellow; moist; silt loam; platy-blocky angular-blocky subangular structure; many roots; few fine calcareous soft concretions (d~2 mm); effervescence when reacted with HCl; earthworm channels; boundary - gradual distinctness, smooth topography.	Alcalic, Turbic, Episiltic) Soil Taxonomy Turbic Haplogelept
BCkg@	BC1cag@	35-60	2.5Y 5/4 yellowish gray; similar to the overlying horizon, differs in heterogenity of colour – horizontal light gray and orange mottles and layers; loam, horizontal heterogenity in texture; big krotovinas at the 50-60 cm depth; platy structure, horizontal layers are locally deformated by cryoturbations; boundary - smooth topography.	Russian Палевая темногуму- совая глеева- тая криотурби- рованная постагроген-
BCkg	BC2cag	60-105	2.5Y 5/4 yellowish gray; differs from the overlying horizon in the absence of turbations and fewer roots; very old krotovina at the 80-90 cm depth.	ная Pale dark- humus gleyish
2BCkg	2BC3cag	105-250	2.5Y 4/3 olive brown; silt loam, differs from the overlying horizons in less expressed horizontal layering, darker colour and higher content of Fe-Mn mottles. Permafrost at 250 cm.	cryoturbic postagrogenic

### Particle-size distribution

Horizon	Depth, cm	Bulk density	Sand >0,063	Silt 0,063-0,002	Clay <0,002
А	0-12(15)	1,27	33,86	59,96	6,18
Bwk	12(15)-35	1,54	32,23	58,77	9,00
BCkg@	35-60	1,50	50,75	38,37	10,88
BCkg	60-105	1,42	44,32	44,02	11,66
2BCkg	105-250	-	26,52	57,40	16,08

Horizon	Depth, cm	pH H2O	pH KCl	EC, dS/m	C wetcomb., %	C drycomb., %	Loss on ignition, %	Fe <sub>2</sub> O <sub>3</sub> d (Mehra- Jackson)	Fe <sub>2</sub> O <sub>3</sub> 0 (Tamm)	Fe <sub>2</sub> O <sub>3</sub> total
А	0-12(15)	8,80	7,65	0,16	1,64	1,91	6,68	0,78	-	-
Bwk	12(15)-35	9,30	7,85	0,16	0,33	0,73	-	0,71	-	-
BCkg@	35-60	9,75	7,90	0,20	0,28	0,34	-	0,76	-	-
BCkg	60-105	9,75	7,95	0,22	0,42	0,42	-	-	-	-
2BCkg	105-250	9,60	7,85	0,25	0,42	0,67	-	-	-	-

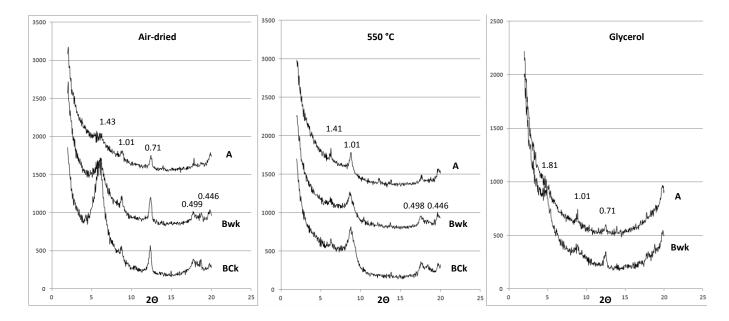
### Cation exchange capacity and exchangeable bases

	NH4OAC								AgTU					BaCl2	
Hori- zon	Depth, cm		Bases	s, cmo	l/kg		CEC		Bases, cmol/kg					GEG	3
		Ca <sup>2+</sup>	Mg <sup>2+</sup>	K+	Na+	Sum	CEC cmol/ kg	Ca <sup>2+</sup>	Mg <sup>2+</sup>	K+	Na+	Sum	ECEC, cmol/ kg	CEC cmol/ kg	CaCO <sub>3</sub>
Α	0-12(15)	22,33	7,15	0,54	0,00	30,01	12,59	12,66	5,90	0,53	0,07	19,15	20,55	26,33	0,50
Bwk	12(15)-35	47,64	13,69	0,16	0,45	61,94	3,36	11,12	9,26	0,19	0,51	21,08	20,89	18,00	3,16
BCkg@	35-60	35,97	12,79	0,10	1,23	50,09	6,85	9,30	9,32	0,15	1,37	20,15	20,49	18,00	1,84
BCkg	60-105	31,40	13,25	0,16	1,71	46,52	5,04	8,42	9,83	0,16	1,89	20,30	21,54	16,33	2,09
2BCkg	105-250	28,03	11,13	0,20	2,17	41,53	6,29	7,54	8,74	0,22	2,30	18,80	22,50	15,50	1,91

### Pedogenesis and Soil classification

This soil is also typical for the territory as soils in profiles 11 and 14 (Cryosols), however permafrost has gone from the control section because of forest cutting and ploughing in 1940s-50s. The soil is calcaric and probably slightly eroded as the upper ploughed horizon is only 12-15 cm in depth. Stagnic features result in classification of this soil in WRB as Stagnic Cambisol (Calcaric, Endosodic, Alcalic, Turbic, Episiltic). In Soil Taxonomy this soil may be classified as Turbic Haplogelept. This name does not reflect stagnic features and the alkalinity of this soil. Russian classification is adequately include main soil features - Pale darkhumus gleyish cryoturbic carbonate postagrogenic (eroded?).





The mineralogical composition of all the horizons of this soil is characterized by the presence of mixedlayered smectite-vermiculite, illite, and kaolinite. The 1.4 nm diffraction maximum is evident in all the horizons, but its intensity increases from the surface horizon to the BCk material. In the A horizon the signal is splitted into two peaks, of 1.43 and 1.48 nm. After heating only minor part of the peak remains at 1.4 nm; the intensities of the 1.4 nm peaks are identical in the samples from all these horizons. After saturation with glycerol the clay fraction of the Bwk horizon shows an expansion of the 1.4 nm mineral to 1.8 nm that confirms the presence of smectite. Strong asymmetry of the peak gives an evidence of the presence of vermiculite packages in the structure of this mineral. The signal at about 1.0 nm is similar in all the horizons. After heating to 550°C the intensity of the peak increases, and the increase is stronger in the BCk horizon than in the surficial horizon, reflecting the initial presence of the 1.4 nm phase. The diffraction maximum at 1.0 nm was interpreted as illite; the ratio of the intensities at 1.0 and 0.5 nm allows suggesting the presence of Mg-rich trioctahedral illite. Also there is a signal at 0.7 nm, which was interpreted as kaolinite, because it did not displace when the 1.4 nm mineral expanded. The intensity of this signal slightly increased with depth. Other minerals include quartz (peaks at 0.404 and 3.34 nm) and plagioclase (0.319 nm).

The interpretation of the mineralogical data is the following. The parent material contains expanding mineral, kaolinite, illite and chlorite. The expanding mineral is either high-charge smectite, or a mixed-layered regular vermiculite-smectite with low percentage of vermiculate layers. In the upper horizons the smectite mineral is destroyed, and the intensity of its signal decreases. The difference in the intensity cannot be ascribed completely to the partial disorientation of clay particles due to the presence of organic matter, because the intensity of the peaks correspondent to other minerals does not change much. The decrease in the intensity of kaolinite signal may be ascribed to the disorientation of clay particles or to the physical destruction of the clay particles; smaller fragments give less intensive signals.

66

### Tabaga post-agrogenic soil. Luvic Phaeozem Albic Turbic. Profile 2-2.

A	South-eastern AUv	0-4	10 YR 2/2 brownish black; moist; slightly	WRB
11	110 v	0 4	hard; silt loam; fine blocky subangular	Luvic
			structure; many grass roots; boundary -	Phaeozem
			clear distinctness, wavy topography.	(Albic, Sodic
A	AUpa	4-20	10 YR 2/1 black matrix with few mottles	Siltic, <u>Turbic</u> )
11	nopu	1 20	of the lighter hue; slightly hard; moist; silt	Since, <u>randie</u> )
			loam; fine blocky subangular structure;	Soil
			many roots; boundary - clear distinctness,	Taxonomy
			smooth topography.	Alfic
A	AU	20-30	10YR 2/1 black; slightly hard; moist; silt	Argicryoll or
	110	20 20	loam; blocky subangular-granular with	Turbic
			elements of platy structure; common roots;	Haplogeloll
			boundary - clear distinctness, smooth	10
			topography.	Russian
AE@	AU-	30-40	10YR 4/1 brownish gray matrix with	Солонец
	SEL@		numerous mottles of a lighter hue; moist;	темногумусо
			slightly hard; silt loam; platy-blocky	вый
			subangular structure; few roots; boundary -	криотурбиро
			clear distinctness, wavy topography.	ванный
EA@	SEL-	40-46	10YR5/2 grayish yellow brown; differs	Dark solonetz
	AU@		from the overlying horizon in a lighter hue,	dark-humus
			less expressed structure and fewer roots;	cryoturbated
			boundary - abrupt distinctness, wavy	
			topography.	
Е	SEL@	46-60	10YR 6/1 brownish gray; slightly hard;	
			slightly moist; silt loam; platy to fine platy	
			structure; many very fine Fe concretions of	
			1-2 mm size; few roots; upper part of	
			plates is lighter than the lower one;	
			boundary - abrupt distinctness, wavy	
			topography.	
EB	SEL-ASN	60-80	10YR 5/2 grayish yellow brown matrix	
			with many fragments of the light gray	
			colour; hard; silt loam; platy-fine blocky	
			angular structure; silt-sized grains of light	
			gray colour inside the plates; 2-4 mm thick	
			horizontal and subhorizontal layers of dark	
			slickenside-like material, probably	
			originating from subsidence, these layers	
			contain many roots; boundary - abrupt	
_			distinctness, wavy topography.	4
Btn	ASN	80-100	Intrapedal mass - 10YR 4/4 brown, on ped	
			faces - 10YR 3/1 brownish black; very	
			hard; silt loam; slightly moist; strong	
			prismatic-blocky angular structure; dark	
			humus-clay cutans on ped faces; few roots;	
			boundary - abrupt distinctness, wavy	
			topography.	

Btn	BSN	100-120	Intrapedal mass - 10YR 4/3 dull yellowish brown, on ped faces - 10YR 4/2 grayish yellow brown; hard; slightly moist; silt loam; prismatic-blocky angular structure; structure is less expressed than in the overlying horizon; common shining humus-clay cutans on ped faces; few roots; boundary - clear distinctness, wavy topography.	
BCk	BCca	120-180	10YR 4/4 brown; slightly hard; moist; silt loam; platy and fine platy structure; few dark mottles along root channels; few roots; effervescence when reacted with HCL Permafrost at 250 cm depth (borehole data)	

#### Micromorphology

A – 20-30 cm. Dark gray-brown sandy-clayey-silty material with an opaque dark fine-dispersed materials (Fig. 5a, b), crumb microstructure. Some unevenness in color due to differences in the composition of the fine material of separate units takes place: the darker aggregates are of Fe-humus composition, more brown –of humus-clay ones.High microglobularity of the fine material is typical.Isotropic plasma includs very rare fine micritic grains, which are visible only at high magnification. A peculiarity of the horizon is the absence of large fragments plant tissues. Therearefungalsclerotiamet.

E@ - 46-60 cm. For two thin sections of this horizon a fundamentally different structural organization and expression of clay cutansare characteristic(Fig. 5c, d). Common micromorphological features are sandy-clayey-silty matrix with an isotropic undifferentiated micromass, in some zones the fine humuscarbonate-clayey material have slightly crystallyticb-fabric. In thin section with a lighter color than the overlying horizon (light brownish) scaily lenticular structure is typical. There is banded distribution of fine particles in the lowerpart of peds and silty infillings on their upper faces (Fig. 5c). In thin section with a darker color a lot of small carbonized tissue fragments occur, the last ones are unevenly distributed and form separate clusters or nests. In some pores there are fresh thin clay coatings, which indicates a weak manifestation of the eluvial-illuvial process (Fig. 5d).

**EB** – **60-80 cm.** Brown with well-pronounced structure – biglarge blocky and prismatic. Compared with the overlying horizon the content of carbonate-clay fine materialincreases, the micromass has distinct stipple-speckled (for one of the thin sections in this horizon) and crystallitic (for another thin section) b-fabric. Typical features are thin clay coatings and quasicoatings, relatively extensive ferruginous patterns and D-rings (Fig. 5e).

**Btn – 90-95 cm.** The main elements of the microstructure similar to a dark crumby spongy humus horizon with a tendency to form platy aggregates (Fig. 5g). The main micromorphological features allow an assumption that it is buried dark humus A horizon. The micromassis carbonate-clay-humus, isotropic (with a few micritic grains). Organic matter is microglobular (humus punctuations).

**Bt** – **100-120 cm.** Dark, isotropicclay-silty-humusmaterial. The horizon is characterized by clay coatingsof different thickness, which are found both in the thin intra- and thick interpedal pores and channels (Fig. 5h). The thickestcutans are of humus-clay composition and splited into separate layers and fragments. The largest charcoal particles are fragmented.

**Conclusion.** Currently the soil gets theeluvial-illuvial differentiation of the fine material. For the eluvial horizon (El @ 46-60 cm) microfeatures related to cryoturbations are characteristic resulted in neighbouring fragments of horizons which are different in microstructure and pedofeatures. Here the eluvial horizon with scaly-lenticular structure and silty infillings on top of the ped's faces (Fig. 5c) and illyuvial horizon with thin clay coatings (Fig. 5d) are distinguished.

In the whole profile the high content of fine organic material is found in the micromass, this defines its isotropic, undifferentiated b-fabric. On this backgroundrecent layered clay coatings and hypocoatings are clearly visible(Fig. 5h).



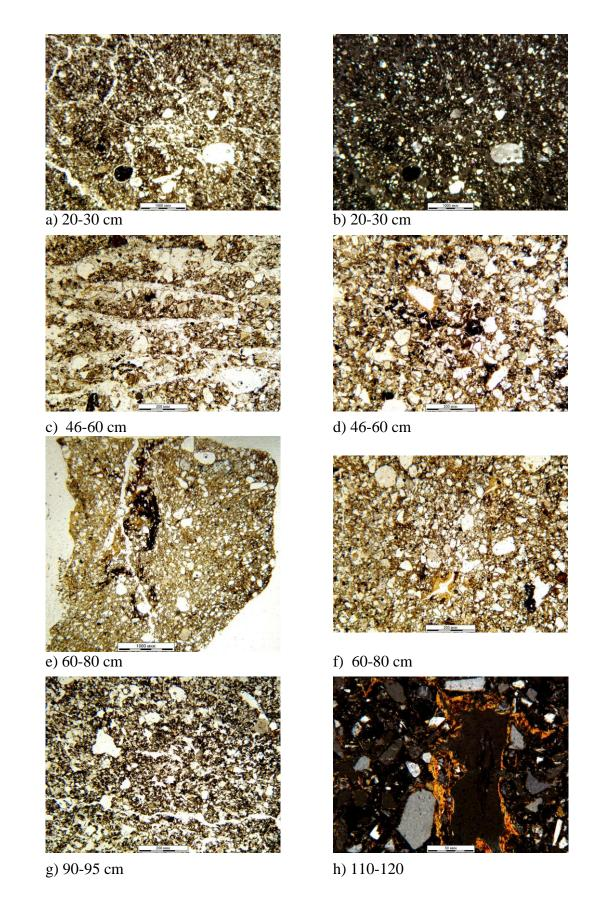


Fig. 5. (prof. 2.2): a) Dark gray, crumb porous material with some difference in the content of iron-clay-humus fine material (PPL); b) the same field, sandy-clayey-silty material with isotropic fine material (XPL); c) area with a lenticular structure with a banded distribution of clay and silty infillings (PPL); d) area with a massive microstructure and thin clay coatings (PPL); e) large blocky structure with thin clayey and thick ferruginous pedofeatures (PPL); f) the same clay coatings in intrapedal mass at higher magnification (PPL); g) high porosity in the buried humus horizon (PPL); h) clay coatings and hypocoatings in isotropic sandy-clayey material (undifferentiated b-fabric) (XPL).

### Particle-size distribution

Horizon	Depth, cm	Bulk density	Sand >0,063	Silt 0,063-0,002	Clay <0,002
А	0-4	1,21	34,47	49,67	15,86
А	4-20	1,55	32,92	51,18	15,90
А	20-30	1,34	28,76	52,80	18,44
AE@	30-40	1,38	30,83	53,09	16,08
EA@	40-46	-	33,52	55,24	11,24
Е	46-60	1,47	38,14	53,84	8,02
EB	60-80	1,13	29,84	57,80	12,36
Btn	80-100	1,60	29,17	51,23	19,60
Btn	100-120	-	36,59	43,83	19,58
BCk	120-180	-	36,52	47,04	16,44

# Analytical data

Horizon	Depth, cm	рН H2O	pH KCl	EC, dS/m	C wetcomb., %	C drycomb.	Loss on ignition, %	Fe <sub>2</sub> O <sub>3</sub> d (Mehra- Jackson)	Fe <sub>2</sub> O <sub>3</sub> 0 (Tamm)	Fe <sub>2</sub> O <sub>3</sub> total
А	0-4	6,95	6,85	0,14	2,95	3,22	8,16	1,26	0,35	3,70
А	4-20	7,20	6,35	0,09	1,96	2,95	6,99	0,88	0,24	3,48
А	20-30	7,50	6,30	0,20	2,23	2,51	8,53	1,06	0,40	4,00
AE@	30-40	7,70	6,25	0,16	1,67	1,98	6,87	1,02	0,27	4,03
EA@	40-46	8,70	6,95	0,16	2,40	2,74	5,57	0,87	0,19	3,28
Е	46-60	8,65	7,15	0,20	0,75	0,86	3,20	0,63	0,26	3,04
EB	60-80	7,75	6,75	0,55	1,34	1,62	8,08	1,04	0,28	3,52
Btn	80-100	8,80	7,00	0,28	0,53	1,20	6,24	0,91	0,25	4,05
Btn	100-120	9,00	7,25	0,29	0,47	0,49	-	0,83	0,19	3,83
BCk	120-180	9,55	8,10	0,46	0,54	1,84	-	0,85	0,20	3,51

# Cation exchange capacity and exchangeable bases

			NH4C	DAC						A	gTU			BaCl2	
	Depth, cm	Bases, cmol/kg					CEC	Bases, cmol/kg					ECEC,	CEC	)3
Hori- zon		Ca <sup>2+</sup>	Mg <sup>2+</sup>	K+	Na+	Sum	cmol/ kg	Ca <sup>2+</sup>	Mg <sup>2+</sup>	K+	Na+	Sum	cmol/ kg	cmol/ kg	CaCO <sub>3</sub>
А	0-4	16,60	4,48	0,87	0,00	21,95	13,88	11,30	3,92	1,04	0,08	16,34	18,85	25,00	-
Α	4-20	14,53	5,49	0,23	0,20	20,46	14,37	9,61	5,00	0,22	0,30	15,13	18,73	22,50	-
А	20-30	16,50	7,73	0,08	2,39	26,70	13,65	8,69	6,03	0,11	2,90	17,72	20,82	29,17	-
AE@	30-40	12,94	7,10	0,07	2,21	22,32	10,56	7,60	5,72	0,05	2,46	15,83	20,07	26,67	-
EA@	40-46	10,44	7,88	0,02	2,70	21,03	10,51	4,54	4,97	0,05	2,81	12,37	19,53	20,83	-
Е	46-60	4,93	5,33	0,00	2,37	12,63	4,21	2,22	3,20	0,03	2,20	7,63	16,31	15,00	-
EB	60-80	14,01	13,20	0,03	5,18	32,40	17,14	3,98	6,46	0,03	4,67	15,14	25,23	29,17	-
Btn	80-100	8,56	13,48	0,11	3,85	26,00	9,60	3,21	7,13	0,07	3,41	13,81	23,98	25,00	-
Btn	100-120	5,19	11,56	0,13	3,73	20,61	7,93	2,66	7,50	0,08	3,29	13,52	23,65	19,17	-
BCk	120-180	127,59	20,27	0,12	2,86	150,84	6,92	8,57	8,92	0,07	2,62	20,18	26,94	12,50	7,87

Horizon	Depth,	Na <sub>2</sub> O	MgO	Al <sub>2</sub> O <sub>3</sub>	SiO <sub>2</sub>	$P_2O_5$	SO <sub>3</sub>	Cl	K <sub>2</sub> O	CaO	TiO <sub>2</sub>	MnO	Fe <sub>2</sub> O <sub>3</sub>
	cm												
А	0-4	1,67	1,66	13,87	58,85	0,17	0,26	0,02	2,68	1,95	0,64	0,07	3,70
А	420	2,00	1,60	13,61	59,36	0,16	0,25	0,03	2,44	1,75	0,60	0,06	3,48
А	20-30	1,39	1,58	13,09	56,15	0,19	0,23	0,02	2,12	1,67	0,61	0,09	4,00
AE@	30-40	1,62	1,64	13,26	57,63	0,12	0,16	0,02	2,22	1,60	0,63	0,04	4,03
EA@	40-46	2,25	1,53	12,30	59,31	0,14	0,17	0,03	2,28	1,56	0,60	0,04	3,28
Е	46-60	2,62	1,35	12,11	61,04	0,07	0,17	0,04	2,40	1,42	0,59	0,04	3,04
EB	60-80	2,14	1,52	12,02	56,18	0,15	0,32	0,04	2,19	1,63	0,61	0,06	3,52
Btn	80-100	1,74	1,99	13,81	56,22	0,12	0,21	0,03	2,21	1,41	0,64	0,06	4,05
	100-	1,89	1,85	13,80	55,74	0,06	0,16	0,03	2,21	1,24	0,55	0,05	3,83
Btn	120												
	120-	1,32	2,54	11,96	50,41	0,09	0,25	0,05	2,03	7,36	0,50	0,04	3,51
BCk	180												

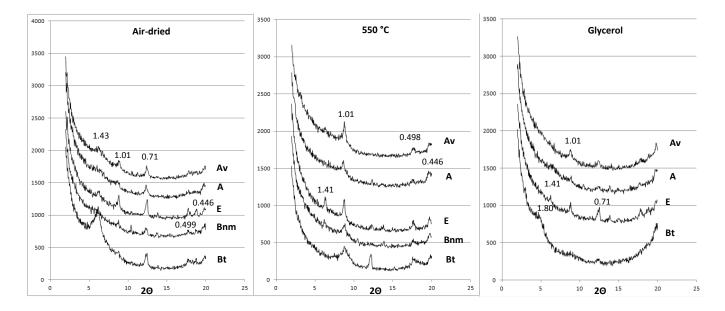
#### Bulk chemical composition, %

#### Pedogenesis and Soil classification

The profile of this soil is not easy to interpret in respect of its genesis. It is mainly related to the subsidence of the surface because of thawing of ice (thermokarst) due to forest cutting and ploughing of this soil. Upper horizons can be accreted and alkaline sodium-induced differentiation can be overlapped by periodical overmoistening and dark humus migration. It is so dark that in parts looks like buried ancient humus horizon, but the whole set of properties confirm the illuial character of it. Now illuvial horizon fits criteria of natric horizon because of cutans and structure but not fit them in exchangeable sodium content.

Now this soil can be classified as Luvic Phaeozem (Albic, Sodic Siltic, <u>Turbic</u>) in the WRB system. In Soil Taxonomy Alfic Argigeloll (like Alfic Argicryoll) would be adequate correlation but now we can classify this soil only as Turbic Haplogeloll, as soils with gelic regime are rare in the USA and thus poorly represented in the Soil Taxonomy.

In Russian classification this soil might have been classified as Dark solonetz dark-humus cryoturbated because of predominance of morphological criteria for Solonetzes in the Russian system.



The mineralogical composition of this profile is complex, and varies greatly between the horizons. A semiquantitative evaluation of the components is presented in the Table.

Horizon	m	ch	S	k	m-v	m-s	ch-v
Av	++			++	++		+
А	+			++	+		+
Е	++	++		++	+		
Bnm	+	+		+	+		
Bt	+	+	+	+		++	

Semiquantitative mineralogical composition of the Profile 2-2

m – mica (illite); ch – chlorite; s – smectite; k – kaolinite; m-v – illite-vermiculite; m-s – illite-smectite; ch-v – chlorite-vermiculite

The entire profile has diffractograms of poor qualitythat can be partly ascribed to the presence of organic matter that favors disordering of clay particles. The two upper horizons A contain a mixture of illite, illite-vermiculite, and kaolinite with a minor presence of chlorite-vermiculite. The content of illite and mixed-layered illite-vermiculite is slightly higher in the surficial horizon than in the deeper subhorizon of A. The E horizon contains illite, chlorite and kaolinite with minor content of illite-vermiculite. The Bnm horizon has an unclear picture, but still it is possible to identify some illite, chlorite, kaolinite, and illite-vermiculite. The Bt horizon has a significant content of swelling mineral, presumably illite-smectite with smectite, with minor addition of illite, chlorite, and kaolinite. Most probably, the initial composition of clays was the same as in the neighboring profile, i.e. included illite, smectite, kaolinite, and chlorite. The pedogenetic processes resulted in the destruction of swelling components in the upper horizons, chlorite transformed to mixed-layered chlorite-vermiculite, and illite and kaolinite showed a relative accumulation in the surface horizon.

Tabaga post-agrogenic soil. Calcic Mo	llic Solonetz Albic. Profile 2-3.
Site 2-3	

Site 2-3	8			
А	AUpa	0-22	Similar to AUpa horizon at site 2-2.	WRB
А	AU@	22-30	Similar to AU horizon at site 2-2, but more	Calcic Mollic
			turbated – with invasions of the fragments	Solonetz
			from lower horizon, platy structure	(Albic,
Е	SEL@	30-41	10YR 7/2 dull yellow orange; slightly	Magnesic,
			moist; slightly hard / hard, silt loam; platy	Siltic, <u>Turbic</u> )
			to fine platy structure; few roots; boundary	
			- abrupt distinctness, wavy topography.	Soil
Btn	BSN	41-60	Intrapedal mass- 10YR 5/4 dull yellowish	Taxonomy
			brown matrix, on ped faces - 10 YR 4/2	Туріс
			grayish yellow brown; hard; slightly moist;	Natricryoll or
			silt loam; prismatic-blocky angular	Turbic
			structure, grayish brown clay cutans on	Haplogellol
			ped faces, from 47 cm depth cutans	
			become more rare; have a tendency to	Russian
			subhorizontal separation; boundary -	Солонец
			abrupt distinctness, smooth topography.	темногуму-
Bk	BCA	60-110	10 YR 5/3 dull yellowish brown; slightly	совый (но со
			hard; moist; silt loam; fine platy structure;	светлосолон
			many carbonates (pseudomycelia and	цовым
			linear forms); few roots; boundary -	горизонтом)
			gradual distinctness, smooth topography.	криотурбиро
BCk	BCca	110-150	10 YR 4/4 brown, loam, similar to the	ванный
			same horizon at site 2-2, but differs in less	Solonetz
			expressed structure	dark-humus
				cryoturbated

## Particle-size distribution

Horizon	Depth, cm	Bulk density	Sand >0,063	Silt 0,063-0,002	Clay <0,002
А	0-22	1,48	31,88	52,88	15,24
А	22-30	1,49	31,58	53,28	15,14
Е	30-41	1,58	37,57	56,11	6,32
Btn	41-60	1,64	31,73	52,85	15,42
Bk	60-110	-	29,04	52,78	18,18
BCk	110-150	-	42,36	44,74	12,9

# Analytical data

Horizon	Depth, cm	pH H2O	pH KCl	EC, dS/m	C wetcomb., %	C drycomb., %	Loss on ignition, %	Fe <sub>2</sub> O <sub>3</sub> d (Mehra- Jackson)	Fe <sub>2</sub> O <sub>3</sub> 0 (Tamm)	Fe <sub>2</sub> O <sub>3</sub> total
А	0-22	7,35	6,30	0,05	2,01	2,39	7,20	1,04	0,19	3,60
А	22-30	8,55	6,85	0,05	1,66	1,95	6,74	1,08	0,20	3,37
Е	30-41	8,55	6,95	0,16	0,33	0,36	-	0,62	0,12	2,78
Btn	41-60	9,45	8,00	0,20	0,65	0,79	-	1,18	0,18	4,19
Bk	60-110	9,55	8,15	0,54	0,59	2,53	-	0,69	0,10	3,16
BCk	110-150	9,50	7,80	0,19	0,29	0,64	-	-	-	3,46

		Be cupe	NH4OA		0	cubic					BaCl2				
			Base	s, cmol	/kg				Base	es, cmo	l/kg		DODO		3
-	Depth, cm	Ca <sup>2+</sup>	Mg <sup>2+</sup>	K+	Na+	Sum	CEC cmol/ kg	Ca <sup>2+</sup>	Mg <sup>2+</sup>	K+	Na+	Sum	ECEC, cmol/ kg	CEC cmol/ kg	CaCO <sub>3</sub>
Α	0-22	14,26	5,49	0,52	0,11	20,37	11,59	11,05	5,11	0,63	0,16	16,95	18,06	20,83	-
А	22-30	14,87	5,82	0,14	0,98	21,80	9,84	12,37	5,60	0,17	1,09	19,22	19,85	16,67	-
E	30-41	4,88	2,89	0,02	1,46	9,24	4,06	3,26	2,43	0,05	1,65	7,40	5,96	7,50	-
Btn	41-60	6,65	14,29	0,18	4,04	25,15	6,99	6,57	13,42	0,16	5,06	25,21	22,70	17,50	0,09
Bk	60-110	167,62	27,55	0,09	4,19	199,44	6,42	19,33	14,59	0,10	4,66	38,68	27,52	14,17	15,42
BCk	110-150	38,45	12,89	0,15	2,35	53,85	6,19	18,60	10,92	0,21	2,73	32,46	24,33	15,83	2,20

#### Cation exchange capacity and exchangeable bases

#### Bulk chemical composition, %

Horizon	Depth, cm	Na <sub>2</sub> O	MgO	Al <sub>2</sub> O <sub>3</sub>	SiO <sub>2</sub>	<b>P</b> <sub>2</sub> <b>O</b> <sub>5</sub>	SO <sub>3</sub>	Cl	K <sub>2</sub> O	CaO	TiO <sub>2</sub>	MnO	Fe <sub>2</sub> O <sub>3</sub>
А	0-22	1,79	1,61	13,44	58,82	0,16	0,23	0,02	2,51	1,80	0,60	0,06	3,60
А	22-30	1,60	1,60	13,26	58,91	0,15	0,19	0,02	2,39	1,87	0,63	0,06	3,37
Е	30-41	2,45	1,27	12,83	64,38	0,07	0,15	0,03	2,40	1,69	0,61	0,03	2,78
Btn	41-60	1,82	2,56	15,00	56,45	0,09	0,24	0,03	2,28	1,69	0,62	0,05	4,19
Bk	60-110	1,13	2,96	10,00	44,56	0,05	0,38	0,07	1,89	14,47	0,41	0,03	3,16
BCk	110-150	1,52	2,34	13,83	54,92	0,06	0,15	0,02	2,26	2,64	0,52	0,04	3,46




#### Pedogenesis and soil classification

This soil has the typical properties of Solonetz both in morphological and chemical ones. The only ultracontinental feature of this soil is well-pronounced cryoturbations. It should be classify as Calcic Mollic Solonetz (Albic, Magnesic, Siltic, <u>Turbic</u>) in the WRB.

Soil Taxonomy in this case is also not adequate because of poor elaboration of the systems for soils with gelic temperature regime. Ideally, it should be Turbic Natrigeloll i.e. something in between of Typic Natricryoll and Turbic Haplogeloll as it is classified now. Russian name is Solonetz dark-humus cryoturbated, however the combination of dark-humus and light-solonetz horizon is not existed in the recent edition of the Russian system.

#### **Observation point. Badland on icy permafrost.**



#### Description

The formation of badland after forest cutting and ploughing at the territory with icy permafrost. The change of temperature regime results in deepening of permafrost table and beginning of ice wedges thawing. The consequences of the processes are catastrophic - irreversible lost of the arable land due to thermokarst development. The pronounced abrupt border of ploughed horizon proves the existence of former agricultural field here.

# **Lena terrace. Stagnic Chernozem Molliglossic Turbic. Profile 5. Site 5** N61<sup>0</sup>55'00,6" E139<sup>0</sup>33'45,0", H~96 m

Established an the .

Establish	ned on the steppe	e site		
Ak	AUpa ca	0-20	10YR 2/2 brownish black; moist; silt loam;	WRB
			blocky subangular with elements of	Stagnic
			granular structure; weak effervescence	Chernozem
			when reacted with HCL; slightly hard;	(Molliglossic,
			many roots; boundary - abrupt distinctness,	Sodic, Siltic,
			smooth topography.	<u>Turbic</u> )
AB@k	AB@ ay ca g	20-32(40)	2.5Y 5/3 yellowish gray matrix with 2.5 Y	
			3/2 brownish black humus pockets; silt	Soil
			loam; fine isometric structure with sharp	Taxonomy
			edges of peds, organized in plates, with	Typic
			elements of granular structure in dark	Cryaquoll
			tongue-shaped pockets; effervescence	or
			when reacted with HCL; slightly hard;	Turbic
			common roots; many orange mottles on	Haplogeloll
			yellowish gray fragments; boundary - clear	
			distinctness, wavy topography.	Russian
Bk	BCA	32(40)-50	10 YR 6/3 dull yellow orange; hard; silt	Чернозем
			loam; platy to fine platy structure; strong	глеев(ат)ый,
			effervescence when reacted with HCL; few	темноязыков
			pseudomycelia; boundary – clear	атый,
			distinctness, wavy topography.	криотурбиро
BCgk	BCgca	50-90	10 YR 5/4 dull yellowish brown; hard; silt	ванный;
			loam; fine crumbly with elements of platy	Chernozem
			structure; many fine hard Fe-Mn	gleyic dark-
			concretions; few roots; effervescence when	tounging
			reacted with HCL; boundary - clear	cryoturbated
			distinctness, irregular topography	
			(influenced by cryoturbations).	
2Cg	D1g	90-150	2.5 Y 6/4 dull yellow matrix; alternating	
			layers of sand and loamy sand, some	
			darker layers, many orange mottles; not	
			structured; NO effervescence when reacted	
			with HCL; boundary - clear distinctness,	
			smooth topography.	
3Cg	D2g	150-220	2.5 Y 6/4 dull yellow matrix with orange	
			and light gray layers; sand to loam texture;	
			very wet in the lower part due to the	
			groundwater at 220 cm.	

### Particle-size distribution

Horizon	Depth, cm	Bulk density	Sand >0,063	Silt 0,063-0,002	Clay <0,002
Ak	0-20	1,19	12,00	64,30	23,70
AB@k	20-32(40)	1,27	10,69	61,97	27,34
Bk	32(40)-50	1,51	10,43	69,25	20,32
BCgk	50-90	1,53	16,85	69,99	13,16
2Cg	90-150	-	81,29	16,73	1,98
3Cg	150-220	-	31,85	55,53	12,62

#### Analytical data

Horizon	Depth, cm	pH H2O	pH KCl	EC, dS/m	C wetcomb., %	C drycomb., %	Loss on ignition, %
Ak	0-20	8,70	7,55	0,13	2,32	3,22	11,85
AB@k	20-32(40)	8,95	7,90	0,26	1,59	2,20	12,17
Bk	32(40)-50	9,00	8,00	0,39	0,37	2,19	-
BCgk	50-90	8,60	7,60	0,42	0,24	0,67	-
2Cg	90-150	9,35	7,70	0,13	0,15	0,39	-
3Cg	150-220	9,00	7,40	0,12	0,31	0,81	-

#### Cation exchange capacity and exchangeable bases

			NH4OA	С				AgTU						BaCl2	
		 	Bases, cmol/kg				CEC		Base	s, cmol	/kg		ECEC	CEC	3
Hori- zon	Depth, cm	Ca <sup>2+</sup>	Mg <sup>2+</sup>	K+	Na+	Sum	CEC cmol/ kg	Ca <sup>2+</sup>	Mg <sup>2+</sup>	K+	Na+	Sum	ECEC, cmol/ kg	CEC cmol/ kg	CaCO <sub>3</sub>
Ak	0-20	66,55	12,79	0,18	0,24	79,76	18,30	25,35	8,35	0,30	0,25	34,24	32,45	32,50	2,55
AB@k	20-32(40)	24,71	19,42	0,10	0,93	45,17	17,10	18,10	16,67	0,16	1,19	36,12	30,12	25,83	9,96
Bk	32(40)-50	20,02	12,93	0,08	1,30	34,33	9,21	17,42	11,67	0,17	1,59	30,86	23,91	15,83	13,12
BCgk	50-90	14,66	7,61	0,05	1,88	24,19	9,21	14,30	7,15	0,17	3,18	24,81	19,65	17,50	5,32
2Cg	90-150	9,49	1,27	0,05	0,12	10,94	1,34	10,16	1,17	0,10	0,16	11,59	8,88	5,00	1,00
3Cg	150-220	9,65	4,99	0,15	1,31	16,09	6,91	7,84	4,26	0,22	1,55	13,87	12,75	11,67	4,16

#### Bulk chemical composition, %

2 4 11 11														
Horizon	Depth,	Na <sub>2</sub> O	MgO	Al <sub>2</sub> O <sub>3</sub>	SiO <sub>2</sub>	$P_2O_5$	SO <sub>3</sub>	Cl	K <sub>2</sub> O	CaO	TiO <sub>2</sub>	MnO	Fe <sub>2</sub> O <sub>3</sub>	
	cm													
Ak	0-20	1,20	3,02	14,01	52,55	0,16	0,26	0,02	2,15	4,00	0,71	0,08	6,16	
	20-	1,33	3,48	13,18	48,53	0,11	0,24	0,05	2,02	7,47	0,59	0,11	6,50	
AB@k	32(40)													
	32(40)-	1,41	3,78	13,35	49,52	0,12	0,26	0,06	2,15	8,35	0,62	0,10	5,57	
Bk	50													
BCgk	50-90	1,64	3,46	15,01	54,59	0,13	0,21	0,11	2,38	3,57	0,67	0,09	5,80	

#### Pedogenesis and Soil classification

This soil is formed on Lena terrace under grassland vegetation. The climatic conditions here are more arid and contrast in summer and winter temperatures because of winter inversions and summer heating of treeless surfaces. The soil has mollic horizon of 20 cm but while mixing with AB horizons it would fit criteria of mollic horizon at least till the depth of 25 cm. Secondary carbonates are manifested undoubtedly and the Bk horizon does not fit criteria of calcic horizon very little (<2% of CaCO3). Stagnic features are well-pronounced and thus this soil is classified as Stagnic Chernozem (Molliglossic, Sodic, Siltic, <u>Turbic</u>) in the WRB. For Soil Taxonomy it might be Turbic Gelaquoll, but there is no such a subgroup in the system, so it is nearer to Turbic Haplogeloll. In Russian system it is Chernozem gleyic (without Quazi) dark-tounging cryoturbated, so it also does not fit criteria of the last version of the RSC.





Profile 5

Profile 6

# Lena terrace. Mollic Endogleyic Solonetz Turbic. Profile 6.

		7,0" E129 <sup>0</sup> 34'02,2 steppe site in the	2" H~98 m local depression. Meadow.	
Lotaon		steppe site in the	iocul depression. Meddow.	
A	AU1	0-10	2.5Y 2.5/1 black; slightly moist; silt loam; blocky subangular with elements of granular structure, when wet granular structure is predominating; slightly hard; weak effervescence when reacted with HCL; many roots; boundary - clear distinctness, wavy topography.	WRB Mollic Hyposalic Endogleyic Solonetz (Siltic, Turbic)
Btn	ASNg	10-35	2.5Y 3/1 brownish black, almost black on ped faces; moist; hard; silt loam; prismatic-blocky angular structure; thin black coatings on ped faces; many roots; various sized channels of soil macro- and mesofauna filled with material from underlying horizons; many fine Fe and Fe-Mn soft concretions; weak effervescence when reacted with HCL; boundary - smooth topography.	Soil Taxonomy Mollic Natraqualf (no Gelaqalfs in ST)
Bng @	ASN- Bg@	35-55	2.5Y 3/1 brownish black material is alternating with 2.5Y 4/1 yellowish gray parts; thin tongues of the upper horizon are observed till the 95 cm depth; slightly hard; silt loam; platy-fine blocky subangular structure; common fine roots; many Fe and Mn soft concretions of dark orange to black colour; weak effervescence when reacted with HCL; boundary - clear distinctness, wavy topography.	Russian Солонец темногуму- совый глеевый криотурби- рованный Solonetz dark
Br@	BG@	55-95	2.5Y 4/3 olive brown matrix with coarse gray olive (10Y5/2) and fine/medium 7.5 YR 4/6 brown mottles; moist; silt loam; platy-blocky subangular structure; slightly hard; many soft Fe concretions from orange to black colour; 5Y 6/2 grayish olive mottles deformated by cryoturbations; boundary - gradual distinctness, smooth topography.	gleyic cryoturbated
BCg @	BCg@	95-120(130)	2.5Y 4/3 olive brown matrix with10 YR 4/4 brown mottles; silt loam; slightly hard; platy- fine blocky subangular structure; many soft Fe concretions; few roots; intrusion of material from lower horizon due to cryoturbations; boundary - abrupt distinctness (change of deposit type), wavy topography.	
2C@	DG@	120(130)- 210	Crumpled into folds layers of alluvial genesis of loamy to coarse sandy texture; alternating layers of 5Y 4/3 dark olive and 10YR 5/6 yellowish brown, 7.5YR 4/6 brown colours; many soft Fe-concretions. Permafrost at 210 cm depth; no additional wetting above permafrost table.	

#### Particle-size distribution

Horizon	Depth, cm	Bulk density	Sand >0,063	Silt 0,063-0,002	Clay <0,002
А	0-10	1,46	32,21	61,87	5,92
Btn	10-35	1,60	33,06	50,14	16,80
Bng@	35-55	1,50	41,36	50,28	8,36
Br@	55-95	1,44	26,20	56,16	17,64
BCg@	95-120(130)	1,43	16,44	67,78	15,78
2C@	120(130)-210	-	33,15	54,77	12,08

#### Analytical data

Horizon	Depth, cm	pH H2O	pH KCl	EC, dS/m	C wetcomb., %	C drycomb., %	Loss on ignition, %	Fe <sub>2</sub> O <sub>3</sub> d (Mehra- Jackson)	Fe <sub>2</sub> O <sub>3</sub> 0 (Tamm)
А	0-10	9,65	7,65	0,22	1,42	1,75	7,42	1,60	0,67
Btn	10-35	10,15	8,30	0,54	0,89	0,96	7,08	1,90	0,90
Bng@	35-55	9,90	7,90	0,34	0,66	1,28	-	1,92	0,55
Br@	55-95	9,25	7,70	0,16	0,43	0,80	-	1,58	0,58
BCg@	95-120(130)	8,65	7,10	0,09	0,50	1,02	-	1,70	0,97
2C@	120(130)-210	8,90	7,25	0,10	0,27	0,50	-		-

#### Cation exchange capacity and exchangeable bases

			NH40	AC				AgTU						BaCl2	
			Ba	ses, cmo	ol/kg		CEC		Base	Bases, cmol/kg				CEC	
Hori- zon	Depth, cm	Ca <sup>2+</sup>	Mg <sup>2+</sup>	K+	Na+	Sum	CEC cmol/ kg	Ca <sup>2+</sup>	Mg <sup>2+</sup>	K+	Na+	Sum	ECEC, cmol/ kg	CEC cmol/ kg	CaCO <sub>3</sub>
А	0-10	14,29	6,72	0,21	8,08	29,30	15,31	10,43	5,42	0,25	9,59	25,69	24,38	25,00	-
Btn	10-35	17,91	7,75	0,22	16,37	42,25	18,84	16,01	6,33	0,23	21,79	44,36	36,96	29,17	0,66
Bng@	35-55	16,74	8,19	0,11	7,90	32,95	12,31	14,43	6,82	0,20	10,01	31,47	26,66	21,67	1,86
Br@	55-95	13,48	7,50	0,12	1,48	22,58	10,86	10,91	6,33	0,21	1,42	18,87	17,86	16,67	-
BCg@	95-120(130)	9,26	7,43	0,14	1,31	18,13	10,90	7,49	7,24	0,13	1,30	16,16	15,53	15,83	-
2C@	120(130)- 210	5,05	5,12	0,12	0,80	11,08	3,99	4,56	5,07	0,11	0,78	10,51	10,05	10,83	-

#### Pedogenesis and Soil classification

This soil is interesting in the fact that being in microlow it is almost leached for calcite but it has tremendous percentage of sodium (up to >50%) and other criteria for nitric horizon. So, according to the WRB it is classified as Mollic Hyposalic Endogleyic Solonetz (Siltic, Turbic).

In Soil Taxonomy it fits the diagnostics of Mollic Natraqualf, as there are no Gelaqalfs in ST.

In Russian classification it is Solonetz dark gleyic cryoturbated.

#### Lena terrace. Hyposalic Solonetz. Profile 7.

	rrace. Hyposali			
	N61 <sup>0</sup> 54'56,0" 1			
Establis	shed on the spot	with predon	ninance of Artemisia & Limonium with a touc	h of sedges,
grasses	, projective cove	er - 70%.		
Ap	AUpa	0-10	10 YR 3/2 brownish black; moist; loose;	WRB
			silt loam; blocky subangular; many roots;	Hyposalic
			weak effervescence when reacted with	Solonetz
			HCL; boundary - abrupt distinctness,	(Siltic,
			smooth topography.	<u>Alcalic</u> )
Btn	ASN	10-25	Intrapedal mass - 10 YR 6/4 dull yellow	
			orange, on ped faces - 10 YR 3/4 dark	Soil
			brown; hard; loam; prismatic-blocky	Taxonomy
			angular structure; all ped faces are covered	Typic
			by opaque humus-clay cutans; few roots;	Natrudalf
			strong effervescence when reacted with	(no Gelalfs in
			HCL; few pseudomycelia; boundary - clear	ST)
			distinctness, smooth topography.	
Bk	BCA	25-50	10 YR 7/4 dull yellow orange; hard; silt	Russian
			loam; platy-blocky subangular structure;	Солонец
			strong effervescence when reacted with	темногуму-
			HCL; few pseudomycelia; few roots;	совый
			boundary - abrupt distinctness, smooth	засоленный
			topography.	постагро-
2C1	D1	50-70	2.5Y 6/4 dull yellow; loose; fine sand; not	генный
			structured; moist; few roots; few soft Mn	абрадиро-
			concretions in the upper part; boundary -	ванный
			abrupt distinctness, smooth topography.	Solonetz
3C2g	D2g	70-120	10 YR 5/4 dull yellowish brown; alluvial	dark-humus
			layers; alternation of yellowish brown,	salinized
			yellow and dull grayish yellow layers;	post-
			sandy loam; bluish gray in the lower part; very wet	agrogenic
	eroded			
			Permafrost at 220 cm (borehole data)	

#### Micromorphology

Ap - 0-10 cm. It is patchy coloured. At a dark gray background brownish-red zones which are different in size and in sharpness of the boundaries (from very sharp to diffuse). Heterogeneity in color is due to the different composition of the micromass. The darkest colour is associated with the clay-humus isotropic fine material. and brown zones are characterized by the carbonaceous-clayey fine material and stipple-speckled b-fabric (Fig. 6a, b). In brownish-red areas, which are often fresh excrements, the micromass is humus-clay-carbonaceous with crystallitic b-fabric. Small fragments of iron-clay coatings, ferrugenous concentric nodules and small typical nodules sometimes occur in these zones (Fig. 6c). The major type of microstructure is complex crumb and fine platy with spheoidal biogenic peds. C/f related distribution pattern is open porphyric, with circular distribution pattern of coarse particles in some zones(Fig. 6d). Sand and coarse-silt size particles are feldspars (acid plagioclases), quartz, amphibole, microcline, fragments of quartzite,muscovite plates, andrare thin plates of biotite. Silicate grains are poorly rounded, angular particles prevail. Organic matter has diverse microforms: 1) strongly altered dark brown plant tissues with the remains of the cellular structure, 2) carboniferous fragments of plant tissues of different sizes, 3) small strongly altered tissue residues, 4) dark dispersed humus (organic pigment) and micro-globular humus (humus punctuations). Recent large roots, having birefringence of cellulose, dissect platy aggregates.

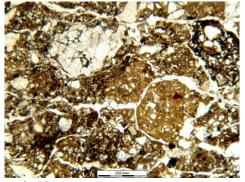
There are also met: 1) biogenic fromboids or their fragments, which are confined mainly to the areas and aggregates with clay-carbonate micromass and 2) multimineral infillings, fragments of clay and silty-humus coatings.

**Btn – 10-25 cm.** Brownish and light brownish material with a predominance of angular-prismatic and coarse-platy aggregates. Compared with the overlying horizon the number of coarse-sand skeletal grains markedly decreased, but the number of plates of biotite, mica, muscovite and carbonate framboids significantly increased (Fig. 6e, f). Mica platelets are randomly distributed in the soil mass. Micromass is clay-carbonate with crystallitic b-fabric. A variety of pedofeatures is typical for the horizon. Complex silty clay-humus coatings (cutans) in observed in some pores (Fig. 6e, f) and their twisted, deformed fragments - papules. Loose silt infillings and fine ferruginous nodules are rare. Biotite plates are splited into separate layers. Carbonates are micritic.


**Bk** – **25-50 cm.** Light brownish silty sand material with a banded (sedimentogenic) particle distribution. The quartz, feldspar and biotite plates dominates in coarse material. The content of fine particles is very low, they are distributed in the form of light gray, almost colorless bands. The grains of iron-containing minerals (Fig. 6g), particularly plates of biotite and amphibole differ by strong degree of alteration, iron accumulation and splitting into separate plates. Some plates of mica are deformed. Destroyed carbonate framboids are characteristic pedofeature, fine-grained carbonate are cryptocrystalline matrix features are characteristic (Fig. 6h). Micrit is a part of the fine material.

**Conclusion.** This profile as based on its micromorphological features, can be classified as Solonetz. The soil is formed onlayered alluvial deposits; from top to bottom the stratification of particles of different size is pronounced. The specific feature of the mineralogical composition of the soil-forming material is a high content of easily weathered minerals - biotite, plagioclase, amphibole, which have their signs of ferruginization. The humus horizon has a high diversity of microforms of humus and plant remains. The presence of framboids - biogenic carbonate pedofeatures - in the largest numbers occurring in aggregates with clay-carbonate micromass, suggest their allochthonous genesis with digging activity of worms. Currently, in the humus zones they have the signs of disintegration and traces of recrystallization. Natric horizon is characterized by complex of clay, silty clay cutans and papules. We assume that the high degree of their alteration deformity and convolution associated with contemporary processes of intensive cryogenic structure formation.

83




a) 0-10 cm




c) 0-10 cm




e) 10-20 cm




g) 25-50 cm




b) 0-10 cm



d) 0-10 cm



f) 10-20 cm



h) 25-50 cm

Fig. 6. Microfeatures of horizons in Hyposalic Solonetz, prof. 7 (a-h):

a) non-uniformity of color and composition of the platy and coprogeneous aggregates, fragment of calcite (PPL); b) the same, isotropic clay-humus micromass in platy aggregates and carbonate-clay crystallitic micromass in excrements (XPL); c) ferruginous nodules and zones of ferruginous impregnation in intrapedal mass (PPL) d) circular distribution of fine sand size particles in the isotropic clay-humus material (XPL); e) humus-clay coating (PPL); f). the same, fresh biogenic carbonate framboids (XPL); g) clayey-silty aggregate among the fine sand grains, and iron coating surrounding mineral grains (XPL); h) cryptocrystalline loose matrix pedofeatures (XPL).



### Particle-size distribution

Horizon	Depth, cm	Bulk density	Sand >0,063	Silt 0,063-0,002	Clay <0,002
Ар	0-10	1,64	25,90	66,40	7,70
Btn	10-25	1,51	34,78	49,72	15,50
Bk	25-50	1,45	35,92	50,16	13,92
2C1	50-70	-	88,72	10,20	1,08
3C2g	70-120	-	58,40	34,22	7,38

# Analytical data

Horizon	Depth, cm	рН H2O	pH KCl	EC, dS/m	C wetcomb., %	C drycomb., %	Loss on ignition, %	Fe <sub>2</sub> O <sub>3</sub> d (Mehra- Jackson)	Fe <sub>2</sub> O <sub>3</sub> o (Tamm)	Fe <sub>2</sub> O <sub>3</sub> total
Ар	0-10	9,90	7,80	0,18	1,12	1,60	7,33	1,41	-	5,64
Btn	10-25	10,30	8,35	0,35	0,69	1,74	7,91	1,04	-	5,50
Bk	25-50	10,30	8,40	0,37	0,23	0,83	-	1,23	-	5,65
2C1	50-70	10,10	7,95	0,13	0,07	0,10	-	-	-	-
3C2g	70-120	9,30	7,70	0,12	1,40	2,10	-	-	-	-

#### NH4OAC AgTU BaCl2 Bases, cmol/kg Bases, cmol/kg ECEC. CEC CEC CaCO<sub>3</sub> Hori-Depth, cmol/ cmol/ cmol/ zon cm Ca<sup>2+</sup> $Ca^{2+}$ $Mg^{2+}$ kg $Mg^{2+}$ kg kg K+ Na+ Sum K+ Na+ Sum 0-10 35,08 4,93 0,19 5,59 45,79 7,16 16,02 2,97 0,07 5,30 24,36 21,54 22,50 1,55 Ap 10,39 9,57 32,54 10-25 19,13 8,00 0,16 37,68 10,51 14,91 8,03 0,03 26,51 19,17 6,96 Btn Bk 25-50 14,18 6,55 0.13 7,33 28,18 5,98 14,53 7,35 0,01 7,17 29,06 21,76 11,67 4,87 2C1 50-70 2,68 0,04 0,96 4,75 1,37 2,21 0,06 0,99 3,96 2,76 4,17 0,20 1,08 0,69 70-120 10,05 3C2g 4,82 0,16 0,72 15,75 3,78 8,50 3,28 0,15 0,65 12,58 9,55 7,50 3,43

#### Cation exchange capacity and exchangeable bases

#### **Bulk chemical composition, %**

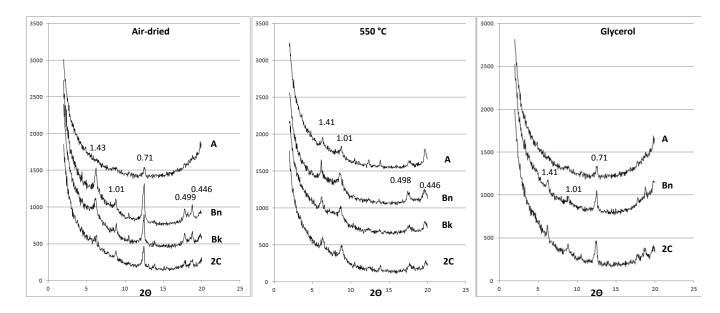
Horizon	Depth, cm	Na <sub>2</sub> O	MgO	Al <sub>2</sub> O <sub>3</sub>	SiO <sub>2</sub>	<b>P</b> <sub>2</sub> <b>O</b> <sub>5</sub>	SO <sub>3</sub>	Cl	K <sub>2</sub> O	CaO	TiO <sub>2</sub>	MnO	Fe <sub>2</sub> O <sub>3</sub>
Ар	0-10	1,82	2,92	14,61	55,41	0,20	0,16	0,02	2,39	3,07	0,65	0,12	5,64
Btn	10-25	2,04	3,47	13,59	50,29	0,16	0,15	0,03	2,19	5,09	0,56	0,08	5,50
Bk	25-50	2,06	3,59	13,47	51,44	0,14	0,17	0,03	2,19	3,71	0,59	0,08	5,65

#### Pedogenesis and Soil classification

This soil was recognized as typical Solonetz of cryogenic area since it was found in the field. Then it was confirmed by analytical and micromorphological data. It is the driest version of Solonetzes of this workshop with pronounced solonetzic structure (surely, without columnar aggregates because of strong frost dissection), cutans and characteristics of exchange bases. The shallow upper horizon is probably related to its erodibility.

In respect to classification it is Hyposalic Solonetz (Siltic, Alcalic) in the WRB and Typic Natrudalf, as there are no Gelalfs in Soil Taxonomy.

In Russian soil classification it is Solonetz dark-humus salinized post-agrogenic eroded.



The mineralogical compositions of clays in all the horizons of this profile are similar, but the crystallization of clays differs between the horizons. All the horizons have as the main components chlorite, illite, illite-vermiculite, and kaolinite. The best shape of the diffraction maximums was observed for the horizons Bn and Bk, and the worst one – to the A horizon. Poor quality of the diffractogram for the A horizon was ascribed both to the presence of organic matter and to the possible mechanical destruction of clay particles on the soil surface. This profile shows almost no evidence of pedogenic transformation of phyllosilicates.

#### SOME GENERAL CHARACTERISTICS OF SOILS

#### **Cryogenic microfeatures**

The basic processes of cryogenic transformation of parent material are the soil-forming processes of pedoturbation - cryoturbation and cryogenic structure formation. These processes overlap and largely transform many diagnostic features of other soil-forming processes - solonetzic, humus-accumulative, redoximorfic iron migration.

Numerous studies of the microstructure of freezing soils on the silty parent material and/or in the course of the experiments resulted in distinguishing of major diagnostic mikrofeatures of cryoturbation and cryogenic structure formation (Van Viliet-Lanoe 1988, 2010; Gubin & Gulyaeva 1997; Rogov, 2009; Konishchev, Rogov, 1977; Ershov, 1988).

In the studied soils of Yakutia there were found different cryogenic microfeatures of structure formation, sorting of particles and cryoturbation (Table). The nature of freezing and thawing determines the resulting structural change, which depend on the degree of dispersion, mineralogical composition, density, moisture saturation of soil-forming material, as well as the conditions and regime of soil freezing and thawing.

Microfeature/ section	Hetero- geneity of micro- structure within a horizon	Lenticu-lar platy aggre- gates	Granular aggre- gates	Circular orienta-tion of coarse mineral grains	Grano- and concentric- striated (ooid) b-fabrics	Silty infillings	Convoluted and fragmented clay coatings and plant residues	Fe nodu- les, stains, coa- tings
Profile 7 Hyposalic Solonetz	+++*	++	+++	+	+++	+++	++	+++
Profile 11 Cambic Cryosol	+	-	+++	+++	++	+++	-	++
Prof.13-1 Salic Fluvisol	-	-	-	-	-	-	-	+++
Prof. 13-2 Stagnic Solonetz	+++	-	-	-	-	-	+++	+
Prof. 14 Cryosol Luvic	-	+++	-	-	-	+++	-	+
Prof. 2.2 Luvic Phaeozem	+++	+++	-	-	+	++	+++	+

Occurrence of microfeatures of cryogenesis in soils of Yakutia

\*Occurrence of microfeatures: "+++" - high, "++" - medium; "+" - low, "-" the absence of

#### Soluble salts in investigated soils

As it was shown in the tables for every profile most of soil horizon has low electric conductivity (EC) and thus low, if any, salinity. Only 9 soil samples have high EC and the calculation of the ES of saturated extract and analyses for different cations and anions content were done for them. The results are in the table. These data were used for soil classification and pedogenic interpretation of the profiles having these horizons.

0	uble salts	– anions	and cation	ns, cmo	l/kg and	lelectro	o condu	ctivity(	EC) of	saturat	ed extra	act, dS/n
	Profile	Horizon	Depth	CO3 <sup>2-</sup>	HCO3 <sup>-</sup>	Cl	SO4 <sup>2-</sup>	Ca <sup>2+</sup>	Mg <sup>2+</sup>	Na <sup>+</sup>	$\mathbf{K}^+$	EC
	2-2	EB	60-80	0	0,93	0,85	1,16	0,08	0,22	2,74	0,10	7,74
	6	Btng	10-35	1,20	5,95	0,90	1,04	0,16	0,69	7,42	0,17	5,13
	7	Btn	10-25	0,50	4,33	1,10	1,80	0,18	0,93	4,49	0,20	13,13
	9-2	AH	0-10	n.d.	13,7	n.d.	2,14	0,04	7,69	8,94	0,11	2,88
	13-1	Ak	0-2	1,50	4,97	n.d.	1,03	0,17	3,11	4,79	0,23	10,78
	13-1	Ck	0-10	3,08	6,69	3,37	1,57	0,17	2,68	8,72	0,19	10,90
	13-1	2Ckzr	10-40	4,05	7,50	11,7	0	0,13	1,99	11,11	0,18	11,70
	13-1	3Ckz	40-60	n.d.	n.d.	n.d.	n.d.	n.d.	n.d.	n.d.	n.d.	8,52
	13-2	2Bgk	20-55	0,50	2,12	2,40	1	0,07	0,47	4,31	0,16	8,52

Soluble salts – anions and cations, cmol/kg and electro conductivity(EC) of saturated extract, dS/m

#### DAY 5. Lena pillars

Lena Pillars Nature Park is famous for its spectacular rock pillars that reach a height of approximately 100 m along the banks of the Lena River in the central part of Yakutia. This natural monument is composed primarily from Cambrian limestone formed more than 500 million years ago. Sediments are richly fossiliferous and have various marine genesis. Fanciful shape of rocks is a result of karst and erosion processes. The pillars are stretching along the shores of the Lena River both as the separate forms and as the cogged walls. The pillars often form rocky buttresses isolated from each other by deep and steep gullies developed by frost shattering directed along intervening joints. Penetration of water from the surface has facilitated cryogenic processes, which have widened gullies between pillars leading to their isolation. Fluvial processes are also critical to the pillars.

The drainage area of the Lena River equals 2490 km<sup>2</sup> and occupies the 8th place in the world. Starting from the Baikal Ridge branches, it is running to the Arctic Ocean, with a total length of 4,400 km. Tremendous masses of water transfer great amount of heat from the south to the north, where insufficient thermo-supply is the main limiting factor. In such a way the Lena not only forms unique mezzo-climatic conditions for plants and animals inhabiting its shores, but also provides a unique "ecological channel" for southern species of flora and fauna, entering far to the North. In the region of the Lena Pillars the river is 5-10 km wide. Just from the concerned point the Lena river bed changes its character. Sandbanks give place to numerous big and small towheads, and the left bank is isolated from a fairway by nearly continuous chain of islands. Due to plenty of islands, sandy rifts and shoals Lena has a very instable fairway in this section.

In the region of the Lena Pillars there is a very peculiar drainage network associated with the main tectonic fractures what determines rectangular structure of the modern river drainage to a large extent. Lena pillars could be considered as the specific form of the underground (deep) karst, dissected by the Lena River under episodic incisions into Lena plateau. Development of deep karst is associated with the work of intra and beneath permafrost waters.

The Lena Pillars area contains variety of Cambrian fossil remains of numerous species, some of them are unique. The representatives of the Siberian faunistic complex with the elements of South taiga and Arctic fauna make up the base of the rather rich contemporary fauna of the park. 21 species of rare and endangered plants grow in the park. In the basin of the middle stream of Lena River the fish fauna counts 31 species. Nesting of 101 bird species was determined on the territory of the park. Fauna as a whole here is typical for the middle taiga subzone of Palearctic with the distribution of such animals as sable, brown bear, squirrel, elk, chipmunk and others. Musk deer, northern pika, mountain-forest form of the reindeer refer to the inhabitants of the mountain-taiga complex. A number of species like Manchurian

deer, field vole, some representatives of cheiroptera and insectivore are characteristic for southern taiga fauna and here is the northern limit of their distribution. The larch-pine or pine-subshrub forests in combination with steppe plots are common for southern slopes, larch forests with spruce are located on the northern ones.



Texts and photos updated from the official website of the Lena Pillars Nature Park: www.lenskiestolby.ru

#### CONCLUSION

The territory of Central Sakha (Yakutia) is exclusive as it has no analogs in the world because of extremely continentality of the climate, expressed in the highest amplitude in the world of the air and soil temperature within a year, in semihumid character of the climate and in the continuous permafrost development. This territory is also characterized by the high variety of the active layer depth (0.7->3 m) induced by local environmental conditions predetermined by topography and related to it natural vegetation and the landuse. All these factors, together with the large age of most surfaces result in the high diversity of soils of Central Sakha (Yakutia) and their specificity and exclusiveness have not been always adequately reflected in the recent systems of soil classification (both national and international ones).

The Mammoth WRB tour is both to enrich the existing classification systems by the knowledge on the soils of this exclusive region and help the local and national specialists to find the positions of the soils they do with in the world soil context.

The problems of existing soil classification systems as it is seen from the ultracontinental region are as follows.

1. Very large contrast of the classification of soils with the permafrost shallower and deeper than two meters. This difference may be induced by slight change of the vegetation cover and the landuse, but in the first case we do with Cryosols of the WRB and in the second one we have not any mention of the permafrost in the soil name. This situation is better in the Soil Taxonomy as it has Gelic order and Geli-suborders and great groups, however in most cases they are poorly elaborated yet, e.g. there is no Gelic suborder in the Alfisol order. Even for the recent Russian soil classification this problem is on the agenda, as permafrost subtype is only taking place in soils with icy permafrost in 1 m. It is in contrast with the local systematics of soils for ultracontinental regions (Sakha, Buryatia), as they have permafrost in a name of any soil with the permafrost, independently of its depth. We suggest to insert the term "supragelic" as a suffix qualifier for the WRB system and for the family level of the Soil Taxonomy for the soils if they have permafrost >2 m and any evidence of its results in the control section, e.g. cryoturbations, redoximorphic and/or salic features. We also recommend inserting the supra-permafrost or deeply-permafrost subtype to the Russian system.

2. The lack of many pedogenic indicators for cold soils in classification systems, e.g. Luvic and Albic qualifiers for Cryosols. Some of them should be shifted from suffix qualifiers to prefix ones, e.g. Reductaquic, as they have the features of the pedogenic character. Our experience showed that the list of prefix qualifiers should be expanded for Cryosols.

3. The not enough number of units in the WRB and subgroups in Soil Taxonomy, as well as subtypes in the Russian system, indicating cryoturbations. There should be added Turbic qualifier to Solonetzes, Stagnosols, Chernozems, Fluvisols, Phaeozems.

92

4. Not-elaborated (or not enough elaborated) Limnic properties for cold soils. There should be added fresh water mollusk shells as the indicators of limnic character. The term "limnic" should be insert in Histel suborder. The post-limnic trend of the pedogenesis should be reflected in the Russian system and relevant horizons should be inserted.

5. The problem of different methods and criteria for diagnostics of natric and salic horizons in permafrost- affected soils. All the methods show that sum of bases could be more than CEC. Criteria for salic horizons are very tough in Soil Taxonomy for cold soils as they can have halophytes at lower EC. Besides classification items there are exist problems, which are in close concern with the classification ones - the problems of soil genesis and climate-induced change in Central Sakha (Yakutia). The genesis of the studied soils is related to both well-known soil-forming processes widely occuring beneath cold regions (solonetzic differentiation, related to sodium and magnesium effect on soil colloids, mollic horizons formation due to roots decomposition and biota activity, mineral weathering, etc.) and specific cryogenic processes, part of which is good readible morphologically on macro- and microlevels. However, not all of them are easily recognized. The periodical upward migration of salts to the freesing front can form the complicated combination of eluvial leaching and carbonates accumulation. The extremely dynamic character of soil moisture and salts content from season to season and from year to year can also result in the intrinsic genetical model of soil formation. Many measurements of important dynamic soil parameters, e.g. pH, should be done for different seasons and years in order to confirm these hypotheses. It also concerns the monitoring of climate change and their consequences for soils, because as we see from the example of site 2, these consequences can be catastrophical.

Speaking about soil genesis of ultracontinental area, we may stress the widespread stagnic features formation in different substrate condition because of the impermeability of seasonally frozen horizons, as well as the crucial role of sodium and magnesium which cannot run away from pedogenic arena because of locking effect of the permafrost. The strong pedogenic effect of little change in environment is also characteristic for ultracontinental areas.

ACKNOWLEDGEMENTS. The Chair of the Division 1 of the IUSS Professor Karl Stahr receives a special gratitude for the financial support for conducting some complex chemical analysis. The authors would like to acknowledge the staff of chemical laboratories of Institute of Geography, Russian Academy of Sciences E.A.Agafonova, A.M.Chugunova, T.A.Vostokova, the staff of eco-analytical laboratory of the Komi Scientific Center Dr. B.M.Kondratenok, T.V.Zonova, A.N.Nizovtsev, the staff of the laboratories in Petrozavodsk T.V. Bogdanova, A.G. Kashtanova, L.I. Skorokhodova, I.S. Inina. Many thanks to P.P.Fedorov for help in the field work, and to M.N.Zheleznyak, M.N.Grigoriev, G.I.Chernousenko for scientific consultations in different fields. The soil studies, which were carried out for the preparation of this book were supported by Russian Foundation for Basic Research (projects 12-04-01457, 13-04-10181).

#### REFERENCES

Alekseev M.N. Stratigraphy of continental Neogene and Quaternary deposits in the Vilyuy Depression and the lower Lena River Valley, Tr. Geol. Inst. Akad. Nauk SSSR, Vol. 51, 1961, 199 pp.

Anisimov O.A. (Ed.). Assessment Report: The main natural and socio-economic consequences of climate change in permafrost areas: a forecast based upon a synthesis of observations and modelling (Greenpeace, 2010)

Cruz-Gaistardo, C. O., García-Calderón, N. E. and Krasilnikov, P. (2006) 'Avances en la cartografía de México con WRB', Memorias del X Congreso nacional y II Internacional de la Ciencia del Suelo, *Suelo, Seguridad Alimentaria y Pobreza*, 6–10 November 2006, Lima, Perú, pp193–196

Deckers, J., Spaargaren, O., Nachtergaele, F., Berding, F., Ahrens, R., Michéli, E. and Schad, P. (2005) 'Rationale for the key and the qualifiers of the WRB 2006', *Eurasian Soil Science*, vol 38, suppl 1, pp6–12

Desyatkin R.V. Soil formation in thermokarst depressions (alases) of the Cryolithozone, Novosibirsk, Nauka, 2008, 324 pp.

Driessen, P., Deckers, J., Spaargaren, O. and Nachtergaele, F. (2001) *Lecture Notes on the Major Soils of the World*, Soil Resources Report 96, UN Food and Agriculture Organization, Rome, 334pp

Elovskaya L.G., Konorovskii A.K., Savvinov D.D. Permafrost- and salt-affected soils of Central Yakutia, Moscow, Nuaka, 1966.

Ershov E.D. (1988) Microstructure of frozen ground. M. Ed. MSU. 1988. 181c.

Ershov E.D. (Ed.), Geocryology of the USSR. Central Siberia, Moscow, Nedra, 1989.

FAO (2006). Guidelines for soil description. Rome. 97 p.

FAO-ISRIC-ISSS (1998) *World Reference Base for Soil Resources*, Soil Resources Report 84, UN Food and Agriculture Organization, Rome

FAO-UNESCO (1974) *Legend of the Soil Map of the World*, UN Food and Agriculture Organization, Rome

Field Guide to Russian soils (2008). Dokuchaev Soil Science Institute, Moscow. 182 p.

Grachev A.F. "Neotectonic map of Northern Eurasian, 1:5 M scale," Moscow, 1997.

Gubin S.V., Gulyaeva L.A. (1997). Dynamic of soil micromorphology fabric. In: Shoba S.

Gerasimova M. and Miedema R. (Eds.). Proc. X Int. Working Meeting on Soil Micromorphology.

Moscow-Wageningen: Printing Service Centre Van Gils B.V., pp. 23-27.

IUSS Working Group WRB (2006) *World Reference Base for Soil Resources*, 2nd edition, World Soil Resources Reports no 103, UN Food and Agriculture Organization, Rome, 128pp

Ivanov M.S. Cryogenic structure of Quaternary deposits in the Lena-Aldan depression, Novosibirsk, Nauka, 1984.

Jones, A., Montanarella, L., Jones, R. (eds) (2006) *Soil Atlas of Europe*, Joint Research Centre, Ispra, 128pp

Kolpakov D.V., Kolpakov V.V., Natapov L.M. Map of Quaternary deposits 1:1 M scale, sheet 5-52,53 (Yakutsk), 1992 (published by VSEGEI, 1998).

Konishchev VN, Rogov VV. (1977). Micromorphology of cryogenic soils. *Pochvovedenie*. Number 2. p. 119-125.

Milanovskii E.E., "Tectonic map of Russia and contiguous territories and aquatories, 1:4 M scale," Moscow, 2007.

Nachtergaele, F. (2005) 'The "soils" to be classified in the World Reference Base for Soil Resources', *Eurasian Soil Science*, vol 38, suppl 1, pp13–19

Nachtergaele, F. O., Spaargaren, O., Deckers, J. A. and Ahrens, R. A. (2000) 'New developments in soil classification World Reference Base for Soil Resources', *Geoderma*, vol 96, no 4, pp345–357

Péwé T.L. and Journaux A. Origin and character of loess-like silt in unglaciated south-central

Yakutia, Siberia, U.S.S.R., Geological Survey Professional Paper 1262, Washington, DC, 1983, 46 pp

Popp S. "Late Quaternary environment of Central Yakutia (NE Siberia): signals in frozen ground and terrestrial sediments," Diss., Potsdam, 2006.

Rogov V.V. (2009). Fundamentals of Cryogenesis. Novosibirsk: GEO [in Russian].

Schad, P. (2008) 'New wine in old wineskins: Why soil maps cannot simply be "translated" from

WRB 1998 into WRB 2006', in Blum, W. H., Gerzabek, M. H. and Vodrazka, M. (eds) *Eurosoil 2008, Book of Abstracts*, BOKU, Vienna, Austria, 4 August 2008, p120

Shishov, L. L., Tonkonogov, V. D., Lebedeva, I. I. and Gerasimova, M. I. (2004) *Classification* and *Diagnostics of Soils of Russia*, Smolensk, Oykumena, 342pp (in Russian)

Skryabin P.N., Skachkov Yu.B., and Varlamov S.P., The thermal state of soils under contemporary climate change in Central Yakutia - Permafrost (volume 2) in *Proc. of the Eighth Intern. Conf. on Permafrost, Zurich, Switzerland, 1063-1066.* 

Soil Survey Staff, 2010. *Keys to Soil Taxonomy, 11th ed.* USDA-Natural Resources Conservation Service, Washington, DC.

Sokolov I.A., Ananko T.V. Konysuhkov D.Ye. "The soil cover of Central Siberia." In: Kimble, J. (Ed.) *Cryosols. Permafrost-Affected Soils*, Springer, 2004, pp. 303-336.

Sokolov R.I., Lopatin B.G., and I.M. Gasheva (Eds.). Geological map of Russia and adjoining water-covered areas, 1:10 M scale, Moscow, 1995.

Soloviev P.A., 1959: Cryolithozone of the northern part of the interfluve between the Lena and Amga. Akad. Nauk SSSR, Moscow, 144 pp. (in Russian).

Spaargaren, O. (ed) (1994) *World Reference Base for Soil Resources (Draft)*, World Soil Resources Reports no 84, UN Food and Agricultural Organization, Rome, 88pp

Troeva E.I. et al. (Eds.). The Far North: Plant biodiversity and ecology of Yakuia (Springer, Dordrecht 2010).

van Reeuwijk L.P. (ed.).(2002). *Procedures for Soil Analyses*. Sixth edition. Wageninger: International Soil Reference and Information Centre

Van Viliet-Lanoë B. (1988). The significance of cryoturbation phenomena in environmental reconstruction. *Journal of Quaternary Science*. 3: 85-96.

Van Viliet-Lanoë B. (2010). Frost Action. In: Stoops G, Marcelino V, Mees F (Eds.).

Interpretation of micromorphological features of soils and regoliths. Amsterdam: Elsevier, p. 81-108.

Wild H. On air temperatures in the Russian Empire, Vol. 2, part IV.St. Petersburg, 1882.